TENTATIVE AGENDA & MEETING NOTICE BOARD OF COUNTY COMMISSIONERS

TUESDAY, MAY 16, 2017 5:30 P.M.

WATAUGA COUNTY ADMINISTRATION BUILDING COMMISSIONERS' BOARD ROOM

TIME	#	TOPIC	PRESENTER	PAGE
5:30	1	CALL REGULAR MEETING TO ORDER		
	2	APPROVAL OF MINUTES: May 2, 2017, Regular Meeting May 2, 2017, Closed Session May 4, 2017, Special Meeting May 8, 2017, Special Meeting		1
	3	Approval of the May 16, 2017, Agenda		15
5:35	4	PUBLIC HEARING TO ALLOW CITIZEN COMMENT ON PROPOSED AMENDMENTS TO THE ORDINANCE TO GOVERN SUBDIVISIONS AND MULTI-UNIT STRUCTURES	Mr. Joe Furman	17
5:40	5	PUBLIC HEARING TO ALLOW CITIZEN COMMENT ON THE FY 2018 PROPOSED BUDGET	Mr. Deron Geouque	77
5:45	6	PROPOSED PROCLAMATION FOR ELDER ABUSE AWARENESS DAY	Ms. Betsy Richards Ms. Stevie John Ms. Angie Boitnotte	81
5:50	7	TAX MATTERS A. Monthly Collections Report B. Refunds & Releases C. Property Tax Appeal D. Unpaid Real Estate Tax Bills	Mr. Larry Warren	87 89 97 101
5:55	8	VAYA HEALTH QUARTERLY REPORT	Ms. Margaret Pierce	103
6:00	9	MISCELLANEOUS ADMINISTRATIVE MATTERS A. A Resolution of Support for An Entrance to the Future Site of the Town of Boone Municipal Complex and County Ball Fields At the Intersection of Hwy 421 and Bamboo Road B. Town of Boone Easement Request	Mr. Deron Geouque	107
		C. Announcements		117
6:05	10	PUBLIC COMMENT		122
7:05	11	Break		122
7:10	12	CLOSED SESSION Attorney/Client Matters – G. S. 143-318.11(a)(3) Personnel Matters – G. S. 143-318.11(a)(6)		122
7.25	13	POSSIBLE ACTION AFTER CLOSED SESSION		122
7:30	14	Adjourn		

AGENDA ITEM 2:

APPROVAL OF MINUTES:

May 2, 2017, Regular Meeting May 2, 2017, Closed Session

May 4, 2017, Special Meeting May 8, 2017, Special Meeting



MINUTES

WATAUGA COUNTY BOARD OF COMMISSIONERS TUESDAY, MAY 2, 2017

The Watauga County Board of Commissioners held a regular meeting, as scheduled, on Tuesday, May 2, 2017, at 8:30 A.M. in the Commissioners' Board Room of the Watauga County Administration Building, Boone, North Carolina.

PRESENT: John Welch, Chairman

Billy Kennedy, Vice-Chairman Larry Turnbow, Commissioner Jimmy Hodges, Commissioner Perry Yates, Commissioner

Anthony di Santi, County Attorney Deron Geouque, County Manager Anita J. Fogle, Clerk to the Board

Chairman Welch called the meeting to order at 8:33 A.M.

Commissioner Hodges opened with prayer and Commissioner Turnbow led the Pledge of Allegiance.

APPROVAL OF MINUTES

Chairman Welch called for additions and/or corrections to the April 18, 2017, regular and closed session minutes.

Vice-Chairman Kennedy, seconded by Commissioner Yates, moved to approve the April 18, 2017, regular meeting minutes as presented.

VOTE: Aye-5 Nay-0

Vice-Chairman Kennedy, seconded by Commissioner Yates, moved to approve the April 18, 2017, closed session minutes as presented.

VOTE: Aye-5 Nay-0

APPROVAL OF AGENDA

Chairman Welch called for additions and/or corrections to the May 2, 2017, agenda.

County Manager Geouque requested to add consideration of an easement request for the River Walk project adjacent to County property.

Commissioner Yates, seconded by Vice-Chairman Kennedy, moved to approve the May 2, 2017, agenda as amended.

VOTE: Aye-5 Nay-0

RIVER WALK PROJECT EASEMENT REQUEST

Mr. Jim Deal, with the developers of the River Walk project on the corner of River and Water Streets, requested a temporary construction easement and a permanent easement for County-owned property adjacent to the development area.

Discussion was held regarding the possibility of a culvert on the County-owned property being repaired by the developers or along with the developers. The developers own the old Southern States property and have a contract on the old Hodges Oil property. If the easement is approved, it would be held until the purchase of the old Hodges Oil property was finalized before filing. Mr. Deal stated that the Town of Boone would not issue permits for the project without approval of the easements.

No action was taken at this time to allow for advice from the County Attorney.

PROPOSED ALLOCATION OF PROJECTED FY 2018 HOME AND COMMUNITY CARE BLOCK GRANT (H&CCBG) FUNDS

Ms. Angie Boitnotte requested the acceptance of the proposed allocation of \$258,498 in Home and Community Care Block Grant (H&CCBG) funds for FY 2018. The required local match is \$28,722 and is present in the Project on Aging's FY 2018 requested budget. Ms. Boitnotte stated that the H&CCBG Committee recommended the funds be allocated as follows:

H&CCBG Service	H&CCBG Allocation	Local Match
In-Home Aide	\$118,938	\$13,215
Congregate Meals	\$44,442	\$4,938
Home Delivered Meals	\$79,320	\$8,814
Transportation	\$15,798	\$1,755
Totals	\$258,498	\$28,722

Vice-Chairman Kennedy, seconded by Commissioner Turnbow, moved to accept the projected allocation in the amount of \$258,498 in Home and Community Care Block Grant funds for FY 2018 and to approve the local match in the amount of \$28,722.

PROPOSED APPLICATION FOR DIVISION OF WATER RESOURCES GRANT FOR MIDDLE FORK GREENWAY

Mr. Joe Furman, Planning and Inspections Director, requested permission from the Commissioners to apply for up to \$200,000 from the NC Division of Water Resources (DWR) for the Middle Fork Greenway, Section 4. This is the section for which PARTF funds are being requested. The match for the DWR grant would be provided through grants and other funds the Middle Fork Greenway Association has on hand. No County funds are requested. The application is due July 1st. Mr. Furman presented a proposed resolution which is required for the application.

Commissioner Turnbow, seconded by Commissioner Yates, moved to authorize staff to apply for \$200,000 from the NC Division of Water Resources (DWR) for the Middle Fork Greenway, Section 4 and to adopt the resolution as presented.

VOTE: Aye-5 Nay-0

FINANCE MATTERS

A. Budget Amendments

Ms. Margaret Pierce, Finance Director, reviewed the following budget amendments:

Account #	Description	Debit	Credit
243102-312100	Boone Rural Current Year Tax Revenue		\$15,000
283102-312101	Foscoe Current Year Tax Revenue		\$13,000
283102-312104	Beaver Dam Current Year Tax Revenue		\$3,000
283102-312105	Stewart Simmons Current Year Tax Revenue		\$7,000
283102-312106	Zionville Current Year Tax Revenue		\$4,000
283102-312107	Cove Creek Current Year Tax Revenue		\$13,000
283102-312108	Shawneehaw Current Tax Revenue		\$2,000
283102-312109	Meat Camp Current Year Tax Revenue		\$5,000
283102-312110	Deep Gap Current Year Tax Revenue		\$2,000
283102-312111	Todd Current Year Tax Revenue		\$2,500
283102-312112	Blowing Rock Current Year Tax Revenue		\$9,000
283102-312119	Creston Current Year Tax Revenue		\$350
244340-469905	Boone Rural	\$15,000	
284340-469901	Foscoe	\$13,000	
284340-469904	Beaver Dam	\$3,000	
284340-469905	Stewart Simmons	\$7,000	
284340-469906	Zionville	\$4,000	
284340-469907	Cove Creek	\$13,000	
284340-469908	Shawneehaw	\$2,000	
284340-469909	Meat Camp	\$5,000	
284340-469910	Deep Gap	\$2,000	
284340-469911	Todd	\$2,500	
284340-469912	Blowing Rock	\$9,000	
284340-469919	Creston	\$350	

The amendment recognized additional projected property tax revenues above the original budgeted amount.

103200-323100	Sales Tax Revenue	\$43,190
104330-469901	Foscoe Fire	\$4,625
104330-469904	Beaver Dam Fire	\$2,725
104330-469905	Boone Fire	\$11,120
104330-469907	Cove Creek Fire	\$7,800
104330-469910	Meat Camp Fire	\$3,985
104330-469912	Blowing Rock Fire	\$4,715
104330-469913	Shawneehaw Fire	\$2,520
104330-469924	Deep Gap Fire	\$5,700

The amendment allocated funds which were above the original projected amounts for sales tax payments to fire departments.

143531-323000	Federal/State Reimbursements		\$6,815
145410-440500	Undocumented Clients		\$11,205
145390-440301	Adoption Assistance IV-B	\$35,300	
145370-469101	CSE-Legal	\$7,000	
145480-438800	Crisis Intervention Program		\$12,140
145410-440002	Low Income Energy Assistance Program		\$12,140

The amendment recognized changes in revenues from DHHS for increased expenditures in CSE legal service and adoption assistance due to additional cases above the estimated amount and energy program allocation reductions. The County's portion of expenses is available from reduced costs for undocumented clients.

143585-323000	Title XX Daycare Revenues	\$63,353
143585-323002	Smart Start Revenues	\$20,000
145850-440900	Title XX Daycare Expenditures	\$63,353
145850-440901	Smart Start Daycare Expenditures	\$20,000

The amendment recognized an additional allocation in daycare funds.

Commissioner Yates, seconded by Commissioner Hodges, moved to approve the budget amendments as presented by Ms. Pierce.

VOTE: Aye-5 Nay-0

B. Capital Purchase Request

Ms. Margaret Pierce presented the following capital purchases to be made with the \$400,000 in additional Medicaid Hold Harmless funds received from the State which were recognized at the April 18 meeting:

Ms. Pierce presented bids for three 2017 Subaru Foresters. They would replace one 2006 Ford Escape (Emergency Management), one 2004 Chevy Blazer, (Tax) and one 2008 Ford F-150 (Planning). The following three dealers submitted bids:

Bidder	Vehicle Price	Taxes and Tag	Total Cost
Tindol Ford Subaru	\$ 22,950	\$ 700	\$ 23,650
Jim Armstrong Subaru	\$ 23,196	\$ 702	\$ 23,898
Modern Subaru	\$ 23,647	\$ 716	\$ 24,363

Modern Subaru was offered the option as a local vendor of matching the low bidder and declined.

Vice-Chairman Kennedy, seconded by Commissioner Turnbow, moved to award the bid to purchase three 2017 Subaru Foresters to Tindol Ford Subaru for total cost of \$70,950.

VOTE: Aye-5 Nay-0

Ms. Pierce presented bids for a maintenance van to replace a 2005 Chevy van currently in use. Shelving and ladder rack will be purchased to outfit the vehicle for use by the electric and plumbing crew at a cost of \$3,260 separate from the vehicle purchase. The following four dealers submitted bids for a 2017 Ford Transit van:

Bidder	Vehicle Price	Taxes and Tag	Total Cost
Modern Ford	\$ 23,900	\$ 723	\$ 24,623
Capital Ford	\$ 24,022	\$ 727	\$ 24,749
Asheville Ford	\$ 24,126	\$ 730	\$ 24,856
Ashe County Ford	\$ 24,226	\$ 733	\$ 24,959

Commissioner Yates, seconded by Vice-Chairman Kennedy, moved to award the bid to Modern Ford to purchase a 2017 Ford Transit van from Modern Ford in the amount of \$23,900 with additional costs of taxes, tag, shelving and ladder racks in the amount of 3,990 for a total cost of \$27,890 is requested.

VOTE: Aye-5 Nay-0

Ms. Pierce presented bids for a 2017 Ford F-150 4X4 truck to replace a 2005 Dodge Ram truck for the Soil and Water Department. The following dealers were contacted, only three submitted bids:

Bidder	Vehicle Price	Taxes and Tag	Total Cost
Modern Ford	\$ 23,999	\$ 726	\$ 24,725
Ashe County Ford	\$ 26,156	\$ 791	\$ 26,947
Capital Ford	\$ 25,960	\$ 785	\$ 26,745
Asheville Ford	No bid received		

Commissioner Turnbow, seconded by Vice-Chairman Kennedy, moved to award the bid to Modern Ford to purchase a 2017 Ford F-150 4X4 and bed liner estimated at \$500 at a cost not to exceed \$25,225 including taxes and tag is requested.

Ms. Pierce presented bids for a 2017 Ford Transit passenger van to replace a 2008 Ford Transit van for the Parks and Recreation Department. The following four dealers were contacted, only two submitted bids:

Bidder	Vehicle Price	Taxes and Tag	Total Cost
Modern Ford	\$ 32,788	\$ 992	\$ 33,780
Ashe County Ford	\$ 33,173	\$ 997	\$ 34,170
Asheville Ford	No bid received		
Capital Ford	No bid received		

Commissioner Yates, seconded by Vice-Chairman Kennedy, moved to award the bid to Modern Ford to purchase a 2017 Ford F-350 Transit Van at a cost of \$33,780 including taxes and tag is requested.

VOTE: Aye-5 Nay-0

Ms. Pierce requested the purchase of a 2017 John Deere utility vehicle to replace a 2002 Gator for the Parks and Recreation Department. NC State contract for a John Deere utility vehicle is \$12,490 which includes a 16% discount on total selling price. Mountaineer Equipment Company in Newland is the closest John Deere dealer and honors the state contract pricing.

Commissioner Turnbow, seconded by Vice-Chairman Kennedy, moved to approve the purchase of a 2017 John Deere utility vehicle at a cost of \$12,490 from Mountaineer Equipment Company.

VOTE: Aye-5 Nay-0

Ms. Pierce requested the purchase of replacement radios for the Sheriff's Office and Emergency Management. The current radios are unable to function on all bands necessary and are at "end-of-life" with no replacement parts readily available. Twenty-eight all band Motorola APX8000 radios with 3 year warranty and chargers at average cost of \$5,988 each are requested for a total cost of \$167,665, which includes a \$609 discount per radio due to the volume of the purchase. Due to the specialize nature of the radios and compatibility requirements with existing equipment, no other quotes are available. Twenty-five radios would be assigned to the Sheriff's Office and three to Emergency Management.

Vice-Chairman Kennedy, seconded by Commissioner Turnbow, moved to approve the purchase of twenty-eight Motorola APX8000 all band radios from Motorola Solutions at a total cost of \$167,665 as requested.

Ms. Pierce requested to approve safety renovations to the vaults in the Clerk of Court and Register of Deed areas. These areas have asbestos containing floor tiles and mastic that needs removed and carpet tiles installed in place of the current flooring. Western Asbestos, Inc. has submitted a quote of \$13,257 to remove and dispose of the tiles and mastic. The quote includes a final air clearance by a third party professional. Work would be completed over weekend periods scheduled in advance with the Clerk of Court and Register of Deeds. Maintenance staff will purchase and install carpet tiles in these areas after Western has completed their work at an estimated cost of \$7,743 for a total project cost of \$21,000. If approved, work is scheduled to be completed before June 30, 2017.

Commissioner Hodges, seconded by Commissioner Yates, moved to approve the proposals from Western Asbestos in the amount of \$13,257 and the overall project cost of \$21,000 including the carpet installation costs.

VOTE: Aye-5 Nay-0

Ms. Pierce requested to replace the existing audio/video equipment in the Commissioner's Board Room and improve the existing security system in the Administration Building. The projects will include modernization of the video equipment, improvement of the sound equipment, and the existing security equipment. Creekside Electronics has reviewed the County Manager's requested list of needs and submitted a quote of \$30,503. A contingency for the project of 3,002 is requested to allow for potential changes necessary to complete the project. Due to the interaction with other County equipment, no other quotes are available. If approved, work is scheduled to be completed before June 30, 2017.

Commissioner Turnbow, seconded by Commissioner Yates, moved to approve the proposal from Creekside Electronics in the amount of \$30,503 and a contingency \$3,002 for a total project cost not to exceed \$33,505.

VOTE: Aye-5 Nay-0

Ms. Pierce requested a change order to the security upgrade project at the Human Services Building for Social Services, Project on Aging and Daymark. The change order is for \$7,495 to change seven outside doors to badge scanners for staff entry.

Vice-Chairman Kennedy, seconded by Commissioner Turnbow, moved to approve the change order for the security upgrade project at the Human Services Building and the proposal from Creekside Electronics in the amount of \$7,495.

Ms. Pierce r	resented the	e following b	oudget amendme	nt detailing the above	purchases:
				6	

Account #	Description	Debit	Credit
103300-323500	Medicaid Hold Harmless Revenue		\$400,000
104140-454000	Capital Outlay – Vehicles (Tax)	\$23,650	
104330-454000	Capital Outlay – Vehicles (Emergency Mgmt.)	\$23,650	
104350-454000	Capital Outlay – Vehicles (Planning)	\$23,650	
104260-454000	Capital Outlay – Vehicles (Maintenance)	\$27,890	
104960-454000	Capital Outlay – Vehicles (Soil/Water Conserv.)	\$25,225	
106120-454000	Capital Outlay – Vehicles (Recreation)	\$46,270	
104310-451000	Capital Outlay – Equipment (Sheriff's Office)	\$148,775	
104330-451000	Capital Outlay – Equipment (Emergency Mgmt.)	\$18,890	
104261-435100	Maintenance/Repair – Courthouse	\$21,000	
104263-435200	Maintenance/Repair – Admin Building	\$33,505	
104275-458000	Capital Outlay – Building (Human Services)	\$7,495	

The amendment recognized Medicaid Hold Harmless revenues and capital purchases as approved above.

Vice-Chairman Kennedy, seconded by Commissioner Yates, moved to approve the budget amendment as presented by Ms. Pierce.

VOTE: Aye-5 Nay-0

MISCELLANEOUS ADMINISTRATIVE MATTERS

A. Presentation of the FY 2018 Capital Improvement Plan (CIP)

The County Manager presented the FY 2017-2018 Capital Improvement Plan (CIP) for review prior to discussion during the upcoming budget work sessions.

B. Presentation of the Manager's FY 2018 Recommended Budget

The County Manager presented his Recommended FY 2018 Budget message and reviewed highlights. He announced upcoming budget work sessions scheduled for 10:00 A.M. on Thursday, May 4, 2017, and 12:00 P.M. on Monday, May 8, 2017. A public hearing will be held on May 16, 2017, at 5:30 P.M. to allow citizen comment on the proposed budget.

C. Proposed Property & Liability Insurance and Workers Compensation Renewals Request

County Manager Geouque stated that renewal rates for property and liability insurance and workers compensation were as follows: for property and liability the rate is \$188,719, which is a \$10,693 increase. The rate for workers compensation is \$252,424, which is a 4.99% decrease. Based on prior years claims experience staff recommended continuing the property deductible at \$5,000.

Vice-Chairman Kennedy, seconded by Commissioner Turnbow, moved to approve the renewals for property and liability insurance and workers compensation from the North Carolina Association of County Commissioners (NCACC), in the amounts of \$188,719 and \$252,424 respectively.

VOTE: Aye-5 Nay-0

D. Selection of Community Center Members

County Manager Geouque stated that an RFQ (Request for Qualifications) for architect services regarding the design and development of the proposed Community Center was advertised. The deadline for submittal of proposals was May 1, 2017. Staff requests the Board appoint two (2) Commissioners along with the County Manager, Maintenance Director, and Parks and Recreation Director to serve as the committee to review the RFQs, interview the selected firms, and recommend a firm to the Board.

No action was taken at this time.

E. Boards and Commissions

County Manager Geouque stated that a member recently resigned from the Valle Crucis Historic Preservation Commission. Mr. Joe Furman stated that the term would expire in June 2017 and requested the Board make the appointment for the remainder of the current term and the additional three-year term that would start July 1, 2017. Ms. Heidi Tester is recommended to fill the vacancy.

Commissioner Yates, seconded by Vice-Chairman Kennedy, moved to waive the second reading and appoint Ms. Heidi Tester to the Valle Crucis Historic Preservation Commission with her term to end in June 2020.

VOTE: Aye-5 Nay-0

F. Announcements

County Manager Geouque announced the following:

- A State of the Child Forum with the themes of Childhood Trauma and Trauma Informed Communities is scheduled for Friday May 5, 2017, from 8:00 A.M. until 4:30 P.M. at Boone United Methodist Church. The opening Keynote Speaker will be Dr. George "Tripp" Ake, a licensed psychologist who specializes in trauma and trauma treatment. Please see the attached email for more information.
- Budget Work Sessions are scheduled for Thursday, May 4, 2017, from 10:00 A.M. to 5:00 P.M. and Monday, May 8, 2017, from 12:00 P.M. to 7:00 P.M. to review the Proposed Budget.
- May 8 13, 2017, has been designated as "Community Pride Week" in Watauga County. Household Hazardous Waste Day will be held during the Community Pride Week on Saturday, May 13, 2017 from 8:00 AM to 12:00 PM. The Sheriff's Office will also be

collecting unused medications, prescription or over-the-counter, at the three local Food Lion locations as well as Foscoe Fire Department on Saturday, May 13, 2017.

- Two public hearings will be held on Tuesday, May 16, 2017, beginning at 5:30 P.M. to allow citizen comment on the following: the FY 2018 Proposed Budget and proposed amendments to the Ordinance to Govern Subdivisions and Multi-Unit Structures.
- The Trustees of Caldwell Community College & Technical Institute invites the Board of Commissioners to a meeting on Wednesday, May 17, 2017, at 6:00 P.M. at the Watauga Instructional Facility on Hwy 105 Bypass, Boone NC, in Room 112.

PUBLIC COMMENT

Ms. Susie Winters, Mr. Wes Weaver, and Ms. Shivonne Quintero shared comments opposing the Maymead Asphalt Plant on Hwy 421. Ms. Judith Phoenix signed up to speak but was not present at the time of public comment.

CLOSED SESSION

At 9:28 A.M., Commissioner Hodges, seconded by Commissioner Turnbow, moved to enter Closed Session to discuss Attorney/Client Matters, per G. S. 143-318.11(a)(3).

VOTE: Aye-5 Nay-0

Commissioner Yates, seconded by Commissioner Turnbow, moved to resume the open meeting at 10:12 A.M.

VOTE: Aye-5 Nay-0

ADJOURN

Commissioner Turnbow, seconded by Commissioner Hodges, moved to adjourn the meeting at 11:10 A.M.

John Welch, Chairman

ATTEST: Anita J. Fogle, Clerk to the Board



MINUTES

WATAUGA COUNTY BOARD OF COMMISSIONERS

SPECIAL MEETING, THURSDAY, MAY 4, 2017

The Watauga County Board of Commissioners held a budget work session on Thursday, May 4, 2017, in the Commissioners' Board Room, Watauga County Administration Building. Those present were: Chairman Welch, Vice-Chairman Kennedy, Commissioner Hodges, Commissioner Turnbow, Commissioner Yates, County Manager Geouque, and Finance Director Pierce.

Chairman Welch called the meeting to order at 10:20 A.M.

County Manager Geouque and Finance Director Pierce reviewed the proposed Fiscal Year 2017-2018 budget for Board discussion.

Board of Education Chairman Ron Henries, Member Jay Fenwick, Member Jason Cornett, and staff members Dr. Scott Elliott and Ly Marze came at 3:15 P.M. to review Watauga County School System budget needs.

The meeting was recessed at 4:45 P.M. until Monday, May 8, 2017 at 12:00 P.M.

John Welch, Chairman

ATTEST:

Deron T. Geouque, County Manager



MINUTES

WATAUGA COUNTY BOARD OF COMMISSIONERS

SPECIAL MEETING, MONDAY, MAY 8, 2017

The Watauga County Board of Commissioners held a budget work session on Monday, May 8, 2017, in the Commissioners' Board Room, Watauga County Administration Building. Those present were: Chairman Welch, Vice-Chairman Kennedy, Commissioner Hodges, Commissioner Turnbow, Commissioner Yates, County Manager Geouque, and Finance Director Pierce.

Chairman Welch called the meeting to order at 12:12 P.M.

Doug Berry, Chief of Stewart Simmons Fire Department, discussed fire tax rate increase as requested by the Commissioners.

County Manager Geouque and Finance Director Pierce continued the review of the proposed Fiscal Year 2017-2018 budget for Board discussion.

The meeting was adjourned at 2:10 P.M.

John Welch, Chairman

ATTEST:

Deron T. Geouque, County Manager

Blank Page

AGENDA ITEM 3:

APPROVAL OF THE MAY 16, 2017, AGENDA

Blank Page

AGENDA ITEM 4:

PUBLIC HEARING TO ALLOW CITIZEN COMMENT ON PROPOSED AMENDMENTS TO THE ORDINANCE TO GOVERN SUBDIVISIONS AND MULTI-UNIT STRUCTURES

MANAGER'S COMMENTS:

A public hearing has been scheduled for citizen input on the proposed amendments to the ordinance to govern subdivisions and multi-unit structures.

After the public hearing, the Board may adopt as presented, adopt with minor modifications, schedule a work session or deny the proposed amendments.

Staff seeks direction from the Board.

PUBLIC HEARING NOTICE

THE WATAUGA COUNTY BOARD OF COMMISSIONERS WILL HOLD A PUBLIC HEARING TO ALLOW CITIZEN COMMENT ON PROPOSED AMENDMENTS TO THE ORDINANCE TO GOVERN SUBDIVISIONS AND MULTI-UNIT STRUCTURES. THE PUBLIC HEARING WILL BE HELD ON TUESDAY, MAY 16, 2017, AT 5:30 P.M. IN THE COMMISSIONERS' BOARD ROOM LOCATED IN THE WATAUGA COUNTY ADMINISTRATION BUILDING AT 814 WEST KING STREET, BOONE, NORTH CAROLINA. INTERESTED PARTIES ARE ENCOURAGED TO ATTEND. FOR INFORMATION OR QUESTIONS PLEASE CALL 828-265-8043.

JOHN WELCH CHAIRMAN



Ordinance to Govern Subdivisions and Multi-Unit Structures

PROPOSED AMENDMENTS

Adopted April 17, 1985 Amended June 17, 2014 As Amended ______, 2017

TABLE OF CONTENTS

ARTICLE I – TITLE	2
ARTICLE II – AUTHORITY AND ENACTMENT CLAUSE	2
ARTICLE III – JURISDICTION AND PURPOSE	2
ARTICLE IV – INTERPRETATION AND DEFINITIONS	3
ARTICLE V – PLANNING BOARD REVIEW AND LEGAL STATUS PROVISIONS	6
ARTICLE VI – PROCEDURES FOR REVIEW AND APPROVAL OF SUBDIVISIONS	7
ARTICLE VII – GENERAL REQUIREMENTS AND MINIMUM STANDARDS OF DESIGN	15
ARTICLE VIII – PLANNED UNIT DEVELOPMENT	24
ARTICLE IX - INSTALLATION OF PERMANENT REFERENCE POINTS AND IMPROVEMENTS	29
ARTICLE X – REGULATION OF MULTI-UNIT STRUCTURES	30
ARTICLE XI - VARIANCES	33
ARTICLE XII – PENALTIES	34
ARTICLE XIII -AMENDMENTS	35

Appendix A:	Guide for Subdivision Development
Appendix B:	Guidelines for Developing Erosion and Sedimentation Control Plans
Appendix C:	Sedimentation and Erosion Control Plan Checklist
Appendix D:	Ownership/Responsibility Form
Appendix E:	Preliminary Plat Checklist
Appendix F:	Final Plat Checklist
Appendix G:	Subdivision Specifications Checklist
Appendix H:	Method of Defining Slope
Appendix I:	Minor Maintenance Checklist
Appendix J:	Buffering and Screening
Appendix K:	Fire Apparatus Access Roads
Appendix L:	Affordable Workforce Housing Policy
Appendix M:	Developer Authorization Form

ORDINANCE TO GOVERN SUBDIVISIONS AND MULTI-UNIT STRUCTURES

WATAUGA COUNTY, NORTH CAROLINA

AN ORDINANCE ESTABLISHING COMPREHENSIVE SUBDIVISION REGULATIONS AND REGULATIONS FOR MULTI-UNIT STRUCTURES FOR WATAUGA COUNTY, NORTH CAROLINA, AND PROVISION FOR THE ADMINISTRATION, ENFORCEMENT AND AMENDMENT THEREOF.

ARTICLE I - TITLE

This ordinance shall be known and may be cited as the <u>Ordinance to Govern Subdivisions and Multi-Unit</u> Structures for Watauga County, North Carolina

ARTICLE II - AUTHORITY AND ENACTMENT CLAUSE

The County Commissioners of the County of Watauga, pursuant to the authority conferred by Chapter 153A, Article 18, of the General Statutes of the State of North Carolina, do hereby ordain and enact into law these Articles and Sections.

ARTICLE III - JURISDICTION AND PURPOSE

SECTION 30. Jurisdiction

On and after the date of adoption, these regulations shall govern each and every subdivision of land and/or multi-unit structure within Watauga County (hereinafter referred to as the "County") and outside the jurisdiction of any incorporated municipality. However, this ordinance may also regulate territory within the subdivision regulation jurisdiction of any municipality whose governing body by resolution agrees to such regulation provided, however, that any such municipal governing body may, upon one year's written notice, withdraw its approval of these County Regulations, and those regulations shall not have further effect within the municipality's jurisdiction.

SECTION 31. Purpose

The purpose of these subdivision regulations is to guide and regulate the subdivision of land and/or multiunit structures within the county in order to preserve the public health, safety, and welfare. The regulations included herein are designed to insure an adequately planned street system and to avoid hazardous conditions; to avoid overcrowding of the land and extreme concentration of population; to secure safety from fire, panic, and other dangers; to provide for adequate water and sewage systems, schools, parks and playgrounds; to insure against flood damage and soil erosion; to facilitate an orderly system for the design, layout, and use of the land; to insure the proper legal description and monumenting of subdivided land; and to provide for the re-subdivision of large land parcels.

ARTICLE IV - INTERPRETATION AND DEFINITIONS

SECTION 40. Word Interpretations

For the purpose of this ordinance, certain words shall be interpreted as follows:

- 40.01 The word "County" shall mean Watauga County, North Carolina.
- 40.02 The words "County Commissioners" shall mean the Board of Commissioners of Watauga County, North Carolina.
- 40.03 The words "Planning Board" shall mean the Planning Board of Watauga County, North Carolina.
- 40.04 The words "Planning Staff" shall mean the staff of Planning and Inspections Department of Watauga County, North Carolina.
- 40.05 The words "Register of Deeds" shall mean the Register of Deeds for Watauga County, North Carolina.
- 40.06 The words "ordinance", "regulations" and "subdivision regulations" shall mean the Ordinance to Govern Subdivisions and Multi-Unit Structures for Watauga County, North Carolina.
- 40.07 The word "may" is permissive.
- 40.08 The word "shall" is mandatory.
- 40.09 The word "lot" includes the words "plot", "parcel", "tract", or "site".
- 40.10 The word "building" includes the word "structure".
- 40.11 The word "street" includes the words "roads and "highway".

SECTION 41. Definitions

For the purpose of this ordinance, certain words or terms used herein shall be defined as follows:

- 41.01 <u>BUILDING LINES</u>. Lines tangent to the exterior surface of a building and parallel to front, side and rear property lines.
- 41.02 <u>BUILDING SETBACK LINE (MINIMUM)</u>. A line parallel with the property line designating an area bordering the property lines on which no building shall be placed.
- 41.03 <u>CUL-DE-SAC</u>. A short subdivision street having but one end open to traffic and the other end being permanently terminated and a vehicular turn-around provided.
- 41.04 DOUBLE FRONTAGE LOT. A continuous (through) lot which borders two or more streets.
- 41.05 <u>EASEMENT.</u> A strip of land designated by the property owner for a specified purpose and use by the public, a corporation, or persons.

- 41.06 <u>LOT</u>. A portion of a subdivision, or any other parcel of land, intended as a unit for transfer of ownership or for development or both.
- 41.07 <u>OFFICIAL MAPS OR PLANS</u>. Any maps or plans officially adopted by the County Commissioners as a guide to the development of the County.
- 41.08 PLANNED UNIT DEVELOPMENT. (PUD) The planned unit development is a permitted use designed to provide for developments incorporating a single type or a variety of related uses which are planned and developed as a unit. Such development may consist of individual lots or common building sites. Common land must be an element of the plan related to affecting the long-term value of the entire development.
- 41.09 PLAT. A map or plan of a parcel of land which is to be, or has been, subdivided.
- 41.10 <u>PRIVATE DRIVEWAY</u>. A roadway serving three (3) or fewer lots, building sites or other divisions of land and not intended to be public ingress or egress.
- 41.11 <u>ROAD, COUNTY STANDARD</u>. A road constructed and dedicated in accordance with provisions as set forth in Article VII, Section 71, with provisions for private maintenance.
- 41.12 <u>ROAD, STATE STANDARD</u>. A dedicated and accepted public right-of-way for vehicular traffic on which is constructed a road which meets the specifications of North Carolina Department of Transportation, (See Article VII, Section 71).
- 41.13 <u>RIGHT OF WAY</u>. A strip of land designated by the owner or other authority or acquired by other over which other person may legally pass, and on which may be constructed a road or utilities.

41.14 SEWAGE TREATMENT SYSTEMS.

- 41.141 <u>Individual Systems</u>. Sewage treatment and disposal systems designed to serve a single connection utilizing the soil for the subsurface disposal of partially treated or treated sewage effluent. Individual systems with a design capacity of less than 3,000 gallons per day will be designed and approved by the Appalachian District Health Department. Individual systems with a design capacity of 3,000 gallons per day or more will be designed by a professional engineer and approved by the designated state agency or the Appalachian District Health Department, whichever is applicable. Individual systems may be shared upon approval of the appropriate agency.
- 41.142 <u>Non-Discharge Systems</u>. Sewage treatment and disposal systems designed to serve multiple connections utilizing the soil for the subsurface disposal of partially treated or treated sewage effluent. Non-Discharge systems will be approved by the designated state agency.
- 41.143 <u>NPDES Systems</u>. Sewage treatment and disposal systems designed to serve multiple connections discharging into surface waters of the state and subject to the National Pollutant Discharge Elimination System (NPDES) permit program. NPDES systems include those that are owned and operated by the County, a municipality, a sanitary district, a property owners association, utility company and any connections thereto. NPDES Systems will be approved by the designated state agency.
- 41.15 <u>SUBDIVIDER</u>. Any person, firm, or corporation who subdivides or develops any land deemed to be a subdivision.
- 41.16 <u>SUBDIVISION</u>. A "subdivision" shall include all divisions of a tract of land into two or more lots, building sites, (including buildings constructed for rental purposes) or other divisions when any one or more of those divisions are created for the purpose whether immediate or future, of sale or building development, and shall include all divisions of land involving the dedication of a new

street or a change in existing streets; provided, however, that the following shall not be included within this definition nor be subject to the regulations prescribed by this ordinance:

- 41.161 The combination or recombination of portions of previously platted lots where the total number of lots is not increased and the resultant lots are equal to or exceed the standards of the county as shown in this ordinance, and documented with a recorded plat or a map attached to recorded deed(s).
- 41.162 The division of land into parcels greater than (10) acres where no street right-of-way dedication is involved.
- 41.163 The public acquisition by purchase of strips of land for the widening or opening of streets.
- 41.164 The division of a tract in single ownership whose entire area is no greater than two (2) acres into not more than three (3) lots, where no street right-of-way dedication is involved, and where the resultant lots are equal to or exceed the standards of the county as shown in this ordinance.
- 41.165 The division of land solely among members of the same family, which shall include all lineal descendants or ancestors plus brothers, sisters, aunts, uncles, fathers-in-law, mothers-in-law, brothers-in-law, sisters-in-law, nieces, nephews and stepchildren by any method of transfer except where the parties contemplate development for resale, and where the resultant lots are equal to or exceed the standards of the county as shown in this ordinance.
- 41.166 The division of land by court ordered/approved division except where the parties contemplate development for resale.
- 41.17 <u>UNIT</u>. A structure or portion of a structure which is a single, habitable dwelling or single place of business.

41.18 WATER SUPPLY SYSTEMS.

- 41.181 <u>Individual Systems</u>. A well, spring, stream or other source used to supply a single connection.
- 41.182 <u>Community Systems</u>. A water system serving two (2) or more connections and not qualifying as a public water supply (PWS) under North Carolina regulations.
- 41.183 <u>Public Systems</u>. A water system owned and/or operated by the county, any municipality, water district, property owner's association, or utility company that qualifies as a public water supply (PWS) under North Carolina regulations.
- 41.19 WORKING DAYS. Days the Watauga County Administrative offices are open for business.

ARTICLE V - PLANNING BOARD REVIEW AND LEGAL STATUS PROVISIONS

SECTION 50 PLANNING BOARD REVIEW AND APPROVAL.

Pursuant to N.C.G.S. 153A-332 unless otherwise noted, no real property within the jurisdiction of this ordinance shall be subdivided and offered for sale or a plat thereof recorded until a preliminary and final plat have been reviewed and approved by the Watauga County Planning Board as provided hereinafter. Plans of group developments for housing, commercial, industrial, or other uses, or for any combination of uses shall be submitted in the same manner as other plats for review by the Planning Board.

SECTION 51 BUILDING PERMITS.

Approval of the final plat by the Planning Board shall be required before issuance of any building permit for a structure to be erected in a subdivision, except in Planned Unit Developments, or up to two (2) may be issued in any subdivision to the owner/developer only, when the owner is also the developer.

SECTION 52 RECORDING OF PLATS.

No subdivision plat of land within the County's jurisdiction shall be filed or recorded until it has been submitted to and approved by the Watauga County Planning Board or Staff, and until this approval is entered in writing on the face of the plat by the designated representative of the County Planning Board.

SECTION 53 DUTY OF REGISTER OF DEEDS.

The Register of Deeds shall not file or record a plat of a subdivision of land located within the territorial jurisdiction of the County that has not been approved in accordance with these provisions, nor shall the Clerk of Superior Court order or direct the recording of a plat if the recording would be in conflict with this section. No subdivision plat of land within a Public Water Supply Watershed shall be filed or recorded by the Register of Deeds until it has been approved in accordance with the provisions of Watauga County's Watershed Protection Ordinances. Likewise, the Clerk of Superior Court shall not order or direct the recording of a plat if the recording of such plat would be in conflict with the watershed protection ordinances.

SECTION 54 SEVERABILITY.

Should any section or provision of this ordinance be decided by the courts to be unconstitutional or invalid, such decision shall not affect the validity of the ordinance as a whole or any part thereof other than the part so declared to be unconstitutional or invalid.

SECTION 55 EFFECTIVE DATE.

This ordinance shall take effect and be in force from and after its enactment the 17th day of April, 1985.

SECTION 56 RELATIONSHIP TO EFFECTIVE CHANGES IN THE ORDINANCE.

It is not intended that this ordinance will in any way repeal, annul, or interfere with any valid permits or approvals which were legally issued under previous ordinances for the use or development of land or structures. In addition, future changes in this ordinance shall not repeal, annul, or interfere with any valid permits or approvals issued pursuant to this ordinance prior to said changes. This provision shall include approved master plans for phased developments. If the density in the approved master plan is not increased, any plats and extensions thereof shall be subject to the ordinance under which the original master plan was approved.

ARTICLE VI - PROCEDURES FOR REVIEW AND APPROVAL OF SUBDIVISIONS

SECTION 60. Plat Required on Any Subdivision of Land.

Pursuant to N.C.G.S. 153A-330, a final plat shall be prepared, approved, and recorded pursuant to the provisions of this ordinance whenever any subdivision of land takes place. Prior to recording, such plat shall be approved pursuant to Article V. To secure such approval, the subdivider shall follow the procedures established in this Article as applicable.

SECTION 61. Submission of Preliminary Plat.

A preliminary plat meeting the requirements of this ordinance shall be submitted for review and shall be approved by the Planning Board before any improvements or land disturbing activities are made in a subdivision. One(1) copy of this plat shall be submitted to the Planning Staff at least two (2) weeks before the meeting of the Planning Board at which time it is to be reviewed. Prior to the meeting and subsequent to staff review, eight (8) copies along with the plat fee as specified in Section 61.01 shall be submitted.

A Developer Authorization Form (Appendix M) must accompany the Preliminary Plat application when the application is made by person(s) other than the land owner(s).

The Planning Staff shall provide that the following agencies be given an opportunity to make recommendations concerning an individual subdivision plat before the plat is approved: Appalachian District Health Department, Department of Transportation, County School District. The Planning Staff shall transmit copies of the plat to those agencies and others upon their request.

The Planning Board shall review the preliminary plat and negotiate with the subdivider for identify any changes required in order that the subdivision may comply with the provisions of this ordinance. and for such other changes as may be found desirable. The Planning Board shall take formal action on the preliminary plat at the first regular meeting date (Normally the 3rd Monday evening of each month) after receipt of the plat. Within five (5) days after its action on the plat, the Staff shall notify the subdivider by letter indicating the action taken.

After receiving approval of the preliminary plat by the Planning Board and the erosion control plan by the staff (and not before that time), the subdivider may proceed to construct the proposed road and other improvements in accordance with the requirements of this ordinance and as shown on the approved preliminary plat.

61.01 Fees. The developer shall pay an inspection fee of an amount specified from time to time by the Watauga County Commissioners. Half of said fee shall be paid at the time of submission of the preliminary plat (the fee shall be paid before the plat will be placed on the Planning Board meeting agenda); the remainder shall be paid at submission of the final plat.

For a planned unit development the developer shall pay an inspection fee at the rate provided above for each structure in the development. No fees are required for master plan review.

SECTION 62. <u>Specifications for Preliminary Plat.</u>

The preliminary plat shall be at a scale of one-hundred (100)feet to one (1) inch or larger and shall be on a sheet, 18" x 24". However, if the size and shape of the property is such that a sheet 18" x 24" will not accommodate the entire tract, a sheet not larger than 24" x 36" may be used, and in unusual circumstances may be at a scale of no smaller than 1"=200'. In addition, the developer shall provide one (1) reproducible 11"x 17" or smaller copy of the plat.

The following information shall be required as applicable:

- 62.01 A sketch vicinity map showing the relationship of the proposed subdivision with the surrounding area.
- 62.02 The location of existing property lines, streets, buildings, water courses, transmission lines, sewers, bridges, and water mains, city and county lines (if adjoining) and any public utility easements.
- 62.03 Boundaries of the tract shown with distances and approximate acreage.
- 62.04 Evidence of access right-of-way from state road.
- 62.05 Names of adjoining property owners and/or subdivisions.
- 62.06 Zoning classification, if any, both on the land to be subdivided and on adjoining land.
- 62.07 Proposed streets, street names, rights-of-way, roadway widths, approximate grades, curve radiuses, and proposed drainage facilities.
- 62.08 Other proposed rights-of-way or easements showing locations, widths and purposes.
- 62.09 Proposed lot lines, lot numbers, and approximate area. Statement that all lots will comply with the Subdivision Regulations.
- 62.10 Proposed minimum building set back lines.
- 62.11 Proposed utility layouts (sewer, water, electricity) showing connections to existing systems or plans for central water system or package sewage system, or designation for individual water and sewage.
- 62.12 Proposed parks, open spaces, or any other public areas.
- 62.13 Name of owner, developer, engineer and registered surveyor.
- 62.14 Title, date, north point, and graphic scale.
- 62.15 Statement of intended use of the lots (single or multi-family).
- 62.16 Evidence of N.C.D.O.T. driveway connection permit, if applicable, shall be submitted prior to preliminary plat approval. commencement of construction.
- 62.17 When an area covered in the plan includes or abuts a water area (stream, river or lake) the following additional information is required:
 - 62.171 Relationship with floodway and flood plain as delineated by the county floodway boundary and flood insurance rate maps.
 - 62.172 Any proposed dock lines beyond which no dock structure may be constructed.
 - 62.173 Methods of providing ingress and egress from uplands to water area.
 - 62.174 Names of the owners of the water area.
- 62.18 A soil erosion control plan (3 copies) shall be submitted to the Planning Staff. Grading shall not commence until the erosion control plan is reviewed and approved by the Planning Staff and the

- Soil and Water Conservation District and a grading permit is issued. See appendix B D for further detail.
- 62.19 If road (s) are to be "county standard", the developer shall maintain the road(s) until such time as a property owners association assumes maintenance. Prior to final plat approval, the developer shall comply with Section 71.011 concerning recording of property owners association road maintenance provisions.

SECTION 63. <u>Minor Subdivisions</u>

- 63.01 Procedures set forth here for handling applications for approval of minor subdivisions are intended to simplify processing of routine small subdivisions with due regard to protection of the public interest.
- 63.02 For the purpose of these regulations, a minor subdivision is defined as any subdivision requiring no variances and consisting of not more than ten (10) lots. One phase of a phased development cannot be considered a minor subdivision unless the entire development is not more than 10 lots.
- After January 1, 2006, all new divisions of land shall comply with all of the requirements of this ordinance, with the exception of the following:. The division of one (1) lot or tract out of a larger tract will be allowed provided 1) the new lots meet the size, dimensional, and setback requirements of this or any applicable ordinance; 2) no public street or road dedication or change in existing public streets or road is involved; 3) the original lot or tract was created prior to January 1, 2006 and is over ten (10) acres in size; or 4) if the original tract is less than ten (10) acres, it shall have been created prior to June 15, 1973, or be otherwise exempt from this ordinance; 5) only one (1) such division shall be allowed from the original tract without total compliance with this ordinance.
- The Watauga County Planning Staff shall review the preliminary plat of each minor subdivision and shall find that it either is or is not a minor subdivision and shall find that it either does or does not meet the requirements of this ordinance. Said findings shall be stated in writing and recorded in the records of the Planning Board. Based upon said findings the Staff shall either approve, not approve, or approve conditionally the proposed minor subdivision.
- A decision by the Planning Staff shall be made within fifteen days of submission of the proposed minor subdivision to the Staff and the decision of the Staff is subject to appeal by the subdivider to the Planning Board which must act on appeals at its next regular meeting.
- A final plat shall be submitted to the Watauga County Planning Staff for consideration and approval before the conveyance of any of the property or the recording of the plat.

SECTION 64. Phased Developments.

If a developer proposes that a subdivision (including PUD's) will be constructed in phases, the following procedure shall apply.

- A master plan showing the entire proposed subdivision and the phases of development, proposed density, proposed type and location of utilities, and proposed development timetable shall be submitted to the Planning Board for approval.
- Each phase of development shall be preceded by submission and approval of a preliminary plat as outlined in Section 62 unless such plat submission is waived by the Planning Board. The master plan may be submitted prior to or simultaneously to submission of the preliminary plat for the first phase of development.

- As each phase is completed, a final plat must be submitted and approved for that phase as outlined in Sections 65 and 66.
- 64.04 Approval of the master plan need not be renewed unless density increases are proposed.

SECTION 65. Submission of Final Plat.

Unless a final plat is submitted to the Planning Board within eighteen (18) months from the date on which the preliminary plat was approved, such action on the preliminary plat shall become void and of no effect, and will necessitate the resubmission of the preliminary to the Planning Board for consideration, except in the case of preliminary plats for Planned Unit Developments, which do not expire. One (1) copy of this plat shall be submitted to the Planning Staff at least two (2) weeks before the meeting of the Planning Board at which time it is to be reviewed. Prior to the meeting and subsequent to staff review, eight (8) copies along with the plat fee as specified in Section 61.01 shall be submitted. Roads and lots shall be clearly marked in the field upon submission of the final plat.

65.01 <u>Final Plat</u>. The final plat shall be drawn on reproducible mylar. The final plat shall constitute only that portion of the approved preliminary sketch plan which the subdivider proposes to record provided that such portion conforms to all requirements of this ordinance. All final plats shall be on sheets with overall measurements of 18" x 24" and shall be on a scale no smaller than 1" = 100'. In addition, the developer shall provide one (1)reproducible 11"x 17" or smaller copy of the plat.

The final plat shall show as applicable:

- 65.011 A sketch vicinity map showing the location of the subdivision in relation to the surrounding area.
- 65.012 The right-of-way lines and easements of all streets and roads, and access right-of-way to state road.
- 65.013 Lot lines and lot numbers showing bearings and distances, and lot sizes. All dimensions should be to the nearest one-hundredth (0.01) of a foot and angles to the nearest minute.
- 65.014 Minimum building setback lines. (Show typical lot setback; not required of all lots.)
- 65.015 Relationship with floodway and flood plain as delineated by the county floodway boundary and flood insurance maps.
- 65.016 Sufficient data to determine readily and reproduce on the ground the location, bearing and length of every street line, lot line, boundary line, and block line whether curved or straight.
- 65.017 Accurate location and description of all monuments and markers and block tie lines.
- 65.018 The names and locations of adjoining subdivisions and streets, and the location and ownership of adjoining un-subdivided property, including water areas.
- 65.019 Title, date, name, and location of subdivision, graphic scale, and true north point.
- 65.020 Name of owner, developer, surveyor, engineer and land planner.
- Reservations for easements, and areas to be dedicated to public use or sites for other than residential use shall be shown on the plat with notes stating their purposes.

65.022 One of the following statements:

Drinking water source to be individual or shared wells (not a community or public water supply). Wastewater disposal method to be septic tanks. Individual lots have/have not been approved by Appalachian District Health Department for septic system.

OR

Drinking water source to be a public water supply (name system if to be connected to existing system, or indicate proposed new supply). Wastewater disposal method to be septic tanks. Individual lots have/have not been approved by Appalachian District Health department for septic system.

OR

Drinking water source to be a community water system (name system if to be connected to existing system, or indicate proposed new supply). Wastewater disposal method to be septic tanks. Individual lots have/have not been approved by Appalachian District Health Department for septic system.

OR

Drinking water source to be individual or shared wells (not a community or public water system). Wastewater disposal method to be NPDES sewer (name system if to be connected to existing system, or indicate proposed new system).

OR

Drinking water source to be a public water supply (name system if to be connected to existing system, or indicate proposed new supply). Wastewater disposal method to be NPDES sewer (name system if to be connected to existing system, or indicate proposed new system).

OR

Drinking water source to be a community water supply (name system if to be connected to existing system, or indicate proposed new supply). Wastewater disposal method to be NPDES sewer (name system if to be connected to existing system, or indicate proposed new system).

- 65.023 Location and size of culverts/ drainage facilities.
- 65.024 Density in units per acre if PUD.
- 65.025 Variances granted, if any.
- 65.026 Reference shall be made on final plat to deed book and page number of recorded Restrictive Covenants and/or Road Maintenance Agreement.
- 65.03 The following certificates shall be shown on the final plat as applicable:

65.031 Certificate of Ownership and Dedication

I (We) hereby certify that I am (we are) the owner(s) of the property shown and described here on, that the property is within the regulatory jurisdiction of Watauga County, and that I (we)

all	streets,				tablish all lots, and dedicate er open spaces to public or	
	DATE				OWNER	
65.03	32 <u>Certi</u>	ficate of Accuracy				
"Th cer res act ma	ne unde rtificate spects c tual surv aximum	rsigned surveyor, being appears was prepared orrect according to the b	in accordance best of his knowl	with N.C.G.S.4 edge and belief	hat the plat upon which this 7-30 as amended, is in all, and was prepared from an 20, with and a maximum field error	
Purs	uant to I	N.C.G.S. 47-30, the surv	eyor shall certify	to one of the fo	llowing.	
a.	That this survey creates a subdivision of land within the area of a county or municipality that has an ordinance that regulates parcels of land;					
b.	That this survey is located in a portion of a county or municipality that is unregulated as to an ordinance that regulates parcels of land;					
c.	Any or	Any one of the following:				
	1.	That the survey is of a new street or change a			nd and does not create a	
	2.	That the survey is of a as a watercourse; or	n existing buildin	g or other struct	ure, or natural feature, such	
	3.	That the survey is a co	ontrol survey.			
d.	That this survey is of another category, such as the recombination of existing parcels, a court ordered survey, or other exception to the definition of subdivision;					
e.	That the information available to the surveyor is such that the surveyor is unable to make a determination to the best of the surveyor's professional ability as to provisions contained in (a) through (d) above.					
65.03	33 <u>Certi</u>	ficate of the Approval of	Water and Sewa	age System		
for full	installat	ertify that the water supp tion, in each lot of the su the requirements of the	ibdivision entitled	l	stem installed, or proposed re hereby approved as	
DA	TE		APPALACHIAI	N DISTRICT HE	ALTH DEPARTMENT	
NC	PUBLI	C WATER SUPPLY SEC	CTION			
NC	DEPT.	OF ENVIRONMENT AN	ND NATURAL RE	ESOURCES		

65.034 Certification of the Approval of Streets and Utilities

acceptable manner an	t streets, utilities and other improvements have been installed in an d according to County specifications in the subdivision entitled or (2) that a security guarantee in
the amount of \$	or cash in the amount of \$ has been to assure completion of all required improvements in case of default.
DATE	WATAUGA COUNTY AUTHORIZED REPRESENTATIVE
65.035 Certificate of Ap	proval of Recording.
Subdivision Regulatio variances, if any, as a plat and that it has be	ne subdivision plat shown hereon has been found to comply with the ns of Watauga County, North Carolina, with the exception of such re noted in the Minutes of the Planning Board and are recorded on the een approved by the Watauga County Planning Board at their regular for recording in the office of the County Register of Deeds.
DATE	WATAUGA COUNTY AUTHORIZED REPRESENTATIVE
65.036 Certificate of Ap (watershed; can	proval of Recording. be combined with 65.035 or 65.040)
	nown here on complies with the Watershed Protection Ordinance and is auga County Planning Board or Staff (choose which is applicable) for er of Deeds Office.
DATE	WATAUGA COUNTY AUTHORIZED REPRESENTATIVE
NOTICE: This propert restrictions may apply.	y is located within a Public Water Supply Watershed – development
65.037 Certificate of Ap	proval and Acceptance of Dedications
L	, the Authorized Representative of Watauga
accepted the dedicati thereon, but assume r	a, do certify that Watauga County approved of this plat or map and has on of the streets, easements, right-of-way, and public parks shown o responsibility to open or maintain the same until, in the opinion of the auga County it is in the public interest to do so.
DATE	WATAUGA COUNTY AUTHORIZED REPRESENTATIVE
65.038 Certification of A	Approval of N.C.D.O.T Division of Highways
	NCDOT DIVISION OF HIGHWAYS
	PROPOSED SUBDIVISION ROAD
CONS	TRUCTION STANDARDS CERTIFICATION
APPR	OVED
DATE	DISTRICT ENGINEER
2,111	(or as otherwise specified by D.O.T.)

65.039 Certificate of Exemption

I hereby certify that the pla	at shown here on is exempt from the Watauga County Ordinance to			
Govern Subdivisions and	I Multi Unit Structures pursuant to Section of the			
ordinance. No approval is required.				
•				
DATE	WATAUGA COUNTY AUTHORIZED REPRESENTATIVE			

65.040 Certificate of Approval of Minor Subdivision

I hereby certify that the subdivision plat shown hereon has been found to comply with the Subdivision Regulations of Watauga County, North Carolina. It has been approved as a minor subdivision as defined in Section 63 of the Subdivision Regulations for recording in the office of the County Register of Deeds.

DATE	WATAUGA COUNTY AUTHORIZED REPRESENTATIVE

(NOTE: Authorized representatives shall be the Director of Planning and Inspections and the Property Development Coordinator II, and in their absence, the Chairman and Vice Chairman of the Planning Board.)

SECTION 66. APPROVAL OF FINAL PLAT.

Upon receipt of the final plat, the Planning Board and Staff shall review it for compliance with the provisions of the ordinance. The Planning Board may approve the plat in whole or in part, or subject to modifications. Failure of the Planning Board to take formal action on the final plat after receipt of the plat at least two (2) weeks prior to the regular meeting date(3rd Monday evening of each month) shall be deemed approval of submitted plat. (The regular meeting may be postponed, but for no more than one (1) week.)The approval of the final plat by the Planning Board shall be on the condition that such plat be recorded in the office of the Register of Deeds within one (1) year after such approval. The original tracing of the final shall be made available by the subdivider for authentication when the Planning Board takes final action approving the plat.

- The developer shall pay an inspection fee of an amount specified from time to time by the Watauga County Commissioners. Half of said fee shall be paid at the time of submission of the preliminary plat; the remainder shall be paid at submission of the final plat. Fees shall be paid before the plat will be placed on the Planning Board meeting agenda.
- For a planned unit development the developer shall pay an inspection fee at the rate provided above for each structure in the development. No fees are required for master plan review.

SECTION 67. Appeals

If either a preliminary or final plat is not approved by the Planning Board, the subdivider may appeal his case to the Watauga County Board of Commissioners within 30 days, by submitting written notice of appeal to the County Manager's Office. The notice of appeal shall state the grounds for the appeal. The County Manager shall schedule a hearing for the next regular Board of County Commissioners' meeting (provided the appeal is received prior to the meeting agenda deadline) and notify the appellant of this meeting. The Board of Commissioners shall render a decision affirming, reversing, or modifying the decision of the Planning Board.

A decision of the Board of Commissioners on an application for Appeal may be appealed to the Watauga County Superior Court by an aggrieved party. Such appeal shall be in the nature of certiorari and must be filed within thirty (30) days of the filing of the decision with the Clerk to the Board.

SECTION 68. Advisory Opinion.

A subdivider is encouraged to submit a sketch to the Planning Staff prior to submission of a preliminary plat if s/he wishes to ascertain the feasibility of development of his property.

ARTICLE VII - GENERAL REQUIREMENTS AND MINIMUM STANDARDS OF DESIGN

SECTION 70. General Requirements.

The subdivider shall observe the following general requirements and principles of land subdivision.

- 70.01 Suitability of Land. Land which has been determined by the Watauga County Planning Board on the basis of engineering and/or other studies prepared by licensed professionals to pose an ascertainable danger to life or property by reason of its unsuitability for the use proposed shall not be platted for that purpose, unless and until the subdivider has taken the necessary measures to correct said conditions and to eliminate said dangers.
 - 70.011 Land subject to flooding may be considered unsuitable for building development. The decision by the Planning Board shall be based on flooding history of the area and survey information furnished by Federal Emergency Management Agency (FEMA) as delineated on the Watauga County Floodway Boundary and Flood Rate Insurance Maps. Subdivision developments shall comply with the Watauga County Flood Damage Prevention Ordinance.
 - 70.012 Generally, property which has a natural cross slope of fifty (50) percent or more is considered unfeasible for subdivision development. Any variance beyond a fifty (50) percent slope shall require the approval of the Planning Board. See Appendix H for method of defining average cross slope
- 70.02 Conformity to Existing Plans. All proposed subdivisions shall conform to any adopted plans for the county and to any applicable regulations of any existing County Zoning Ordinance. Whenever a tract to be subdivided embraces any part of a state maintained road, as designated on any officially adopted plan, such part of such public right-of-way shall be platted by the subdivider in the location and at the width indicated by said plan and provisions of this ordinance.
- 70.03 <u>Driveway Connection Permit.</u> A driveway connection permit issued by NC Department of Transportation shall be obtained. A Traffic Impact Analysis shall be required from the applicant under the following circumstances, unless the Planning Staff and NCDOT concur that one is unnecessary:
 - (1) The development proposes to have access to any public road at a location where sight distance in any direction along the road is less than 500 feet; or
 - (2) The development proposes access onto a public road that does not have a paved width of at least 18 feet; or

- (3) The development proposes access to a public road with current NCDOT traffic counts that are 85% of capacity shown in the most recent Watauga County Comprehensive Transportation Plan and based upon ITE trip generation rates is projected to generate 1,500 or more weekday trips; or
- (4) The Planning Staff determines that the proposed project will have a potential negative impact on the public road system due to the size of the project or existing transportation system or determines that there are safety concerns with the driveway location and design. If a traffic impact analysis is performed and that analysis concludes that improvements are required to the transportation system, the applicant may be required to complete those improvements in connection with the project as a condition of issuing a permit. Unless an agreement is executed by the County in which the time for the improvement is specified, the improvement shall be completed prior to issuance of final plat approval.
- 70.04 <u>Coordination and Continuation of Streets</u>. The proposed street layout within a subdivision shall be coordinated with the existing street system of the surrounding area and where possible, existing principle streets shall be extended.
- Access to Adjacent Properties. Where, in the opinion of the Planning Board it is necessary to provide for street access to an adjoining property, proposed streets shall be extended by dedication to the boundary of such property and a temporary turnaround shall be provided. This provision shall apply only to roads which will be state maintained (dedicated to the public).
- 70.06 Access Right-of-Way. Where a right-of-way, less than forty-five (45) feet, which provides access to property proposed for subdivision had been granted prior to June 15,1973, and the developer presents proof in writing that s/he cannot feasibly obtain a forty-five (45) foot right-of-way to the property then s/he may be permitted to develop the property provided s/he secure at least a thirty (30) foot right-of-way into the property proposed for subdivision. If the right-of-way is less than thirty (30) feet, the Planning Board may grant a variance for development provided that the road width will meet county standards. Less-than-county-standard-width may be permitted under extreme circumstances in the judgment of the Planning Board, provided the access right-of-way is no greater than 300 feet in length and there are no view obstructions from either end of the access. Roads providing access to subdivisions shall meet the same standard as the roads within the subdivision unless a variance specifying otherwise is granted by the Planning Board. In all cases where less than a forty-five (45) foot right of-way is used for access to a subdivision, this fact shall be contained in the disclosure statement and shown on the final plat as specified in Subsection 65.012. For purposes of this section, access road shall not include any statemaintained road. When an access road passes by an existing structure, the subdivision developer shall make efforts to protect the structure(s) from visual, noise, stormwater and other impacts potentially caused by the access road.
- 70.07 <u>Large Tracts or Parcels</u>. Where land is subdivided into larger parcels than ordinary building lots, such parcels should be arranged so as to allow for the opening of future streets and logical further re-subdivisions.
- 70.08 <u>Marginal Access Streets</u>. Where a tract of land to be subdivided adjoins a principal arterial street or a major arterial street, the subdivider may be required to provide a marginal access street parallel to the arterial street or reverse frontage on a minor street for the lots to be developed

- adjacent to the arterial. Where reverse frontage is established, private driveways shall be prevented from having direct access to the expressway.
- 70.09 Lots. All lots shall front, except as provided in Section 72.016, with a minimum of forty (40) feet on a dedicated through street; thirty (30) feet on cul-de-sacs. Double frontage lots shall be encouraged where terrain necessitates double frontage for reasonable access to property.
- 70.010 Street Names. Proposed streets which are obviously in alignment with existing streets shall be given the same name. In assigning new names, the provisions of the Ordinance Establishing Names For Public And Private Roads In Watauga County shall apply. Street names shall be subject to the approval of the Planning Staff.
- 70.10 <u>Name of Subdivision</u>. The name of a subdivision shall not duplicate nor closely approximate the name of an existing subdivision within the county.
- 70.11 <u>Natural Assets.</u> In any subdivision due consideration will be given to preserving natural features such as trees, ponds, streams, rivers, lakes and for any historical sites which are of value not only to the subdivision but to the county as a whole.
- 70.12 <u>Erosion Control</u>. In order to prevent soil erosion and sedimentation of streams, springs, flat water bodies, or other drainage networks, the subdivider shall retain the natural vegetation cover wherever possible. Further, land cleared of the natural vegetation shall be reseeded or replanted with an appropriate vegetative cover which shall be approved by the Planning Staff and Soil and Water Conservation District. In all cases of street construction, or land disturbing activity of one half (1/2)acre or more, the subdivider shall comply with the Watauga County Soil Erosion Control Ordinance. In addition, the grading plan and specifications controlling execution of land-disturbing activities shall adhere to the following standards:
 - A. Maximum cut slopes shall be 2H: 1V.
 - B. Maximum fill slopes shall be 2H:1V.
 Innovative designs exceeding the slope standards specified herein may be approved when accompanied by a site-specific subsurface investigation, report and recommendation performed by a registered professional engineer competent in geotechnical engineering. In any event, all grades shall be sloped to drain surface water away from buildings, pavements, slopes and structures.

Also see appendix B-D for further detail.

- 70.13 <u>Storm Water Drainage</u>. The subdivider shall provide an adequate drainage system for the proper drainage of all surface water. The design of such a system shall be subject to the approval of the Planning Staff.
 - 70.131 No surface water shall be channeled or directed into a sanitary sewer.
 - 70.132 Where feasible, the subdivider shall connect to an existing storm drainage system.
 - 70.133 Where an existing storm drainage system cannot feasibly be extended to the subdivision, a surface drainage system shall be designed to protect the proposed development and adjoining property from water damage.
- 70.14 <u>Proposed Water and Sewage Systems</u>. The preliminary subdivision plat must be accompanied by satisfactory evidence as to the proposed method and system of water supply and sanitary sewage collection and disposal.

- 70.141 Where the system is to be connected to the system owned and operated by the Towns of Boone, Blowing Rock, Beech Mountain, Seven Devils, or any associated sanitary district, or any sanitary facility of Watauga County, but not constructed by the municipalities or county, the preliminary subdivision plat shall be accompanied by a letter of approval from the proper official representing the owner of the existing system to which the proposed system is to be connected. After preliminary approval but prior to installation of a public water or sewer system, the developer shall present to the Planning Board plans for the proposed system, prepared by a registered engineer and approved by the proper official representing the owner of the system to which the proposed system is to be connected, and by the designated state agency.
- 70.142 Where community water/sewer systems are proposed, the preliminary plat shall be accompanied by a letter of approval from the proper official of the designated state agency or the Appalachian District Health Department, whichever is applicable. The developer shall note the type of systems to be utilized on the preliminary and final plat and shall record with the Watauga County Register of Deeds an instrument setting forth provisions for the establishment of a property owner's association for the purpose of assessing dues for maintenance of the community systems by purchasers of property which will be served within the development. The developer shall maintain community systems at least until such time that the property owner's association assumes maintenance.
- 70.143 Where the proposed system does not contemplate the use of facilities owned and operated by any of the above, the developer shall note on the preliminary and final plat that each lot shall have an individual water supply and sewage disposal facility to be approved by the Appalachian District Health Department. The developer shall note further which lot(s) have or have not received prior approval for septic tank use by the Appalachian District Health Department.
- 70.15 <u>Cemeteries</u>: Where a subdivision plat encompasses an existing cemetery whether active or abandoned the subdivider shall provide permanent access to the cemetery.

SECTION 71. <u>Design Standards for Streets</u>

The design standards for subdivision streets shall meet either the minimum construction standards for secondary roads as required by the N.C. Department of Transportation or the minimum construction requirements for county standard roads. When state standards are to be met, the developer shall submit proposed road specifications for the approval of the local Department of Transportation office prior to submitting a preliminary plat. It is recommended that subdivision roads be constructed to meet D.O.T. requirements in all areas where terrain is suitable for D.O.T. approval.

- 71.01 County Standard Roads. County standards may be utilized under the following conditions:
 - 71.011 Prior to the recording of the final plat, the developer shall record a Declaration of Restrictions and/or approved Road Maintenance Agreement having provisions for the establishment of a property owner's association for the purpose of assessing dues for road maintenance. The developer shall maintain the road at least until such time that the property owner's association assumes maintenance.
 - 71.012 County standard roads shall be maintained to the original graveled or paved width.
 - 71.013 The Planning Staff may perform periodic inspections to insure that the roads are being maintained to the required width.
- 71.02 <u>Design Requirements for County Standard Roads</u>.
 - 71.021 Right-of-Way Width. Right of way width for County standard roads shall be not less than forty-five (45) feet.

- 71.022 <u>Width of Road.</u> Graded width of road bed including ditch and shoulder areas shall have a minimum width of twenty five (25) feet. This amount may be reduced pursuant to Section 71.024.
- 71.023 <u>Stoned or Paved Area</u>. Road travel area may be either stoned or paved, and shall have a minimum width of twenty (20) feet.
 - 71.0231 Where stone is used, it shall be "crusher-run" or DOT approved "ABC" stone compacted to a minimum of four (4) inches. In locations where soil conditions require additional stone to attain a stable road bed, the developer shall add the required amount of stone before attaining approval of the final plat.
 - 71.0232 If the developer elects to pave county standard roads, s/he shall meet requirements of the State Department of Transportation pertaining to stone base and top surface.
 - 71.0233 In the case of roads which were approved and for which construction began prior to the adoption of the 20-foot width requirement on May 15, 2012 the Planning Board may allow 18-foot road width provided the Board determines the following:
 - a) the subject road received a preliminary plat approval prior to May 15, 2012, and
 - b) the road was substantially completed to the formerly-required 18 foot width, and
 - c) it is impractical from an engineering or environmental perspective to increase the width to 20 feet. Examples include, but are not limited to: 1)underground utilities have been placed in the road right-of-way, 2) cut and fill slopes have been stabilized and additional grading would unnecessarily affect the slopes, and 3) the subject road segment is the final segment of an existing road.
- 71.024 Shoulder Areas and Ditches. Shoulder area on cut side shall be a minimum of four (4) feet in width and shall provide a drainage ditch of adequate size to accommodate storm water run-off based on terrain and location. Shoulder width on fill side shall be a minimum width of three (3) feet. In locations where cuts are required on both sides of the road, drainage ditches and shoulders shall occupy approximately three and one-half (3 1/2) feet wide on each side. The Planning Staff may recommend shoulder design which differs from the above during site inspection and depending upon terrain and cut and fill. In addition, the staff may approve a reduction in shoulder area on the ditch side of up to one and one-half (1 1/2) feet where the road is paved and "roll type" curb and gutter is used. The total reduction in shoulder area could be three (3) feet if there is a ditch on both sides. This reduction is dependent upon adequacy of this design to handle runoff as calculated by the erosion control plan.
- 71.025 <u>Road Grades</u>. Maximum grade shall be fifteen (15) percent. A variance up to eighteen (18) percent may be granted by the Planning Board in extreme cases where terrain prohibits a lesser grade to attain access to a nearby area, if in the opinion of the Planning Board such variance will not create a hazardous or destructive condition. In no case shall a variance be granted for road grades exceeding eighteen (18) percent.

In addition, for any road containing grade(s) exceeding fifteen (15) percent, the entire road network shall be paved unless deemed unnecessary by the Planning Board in considering the variance. The Planning Board may require the placement of safety barriers on curves of such roads. The Planning Board shall also require a slope stake road profile for roads (or portions of roads where practical) with grade(s) fourteen (14) to eighteen (18) percent subsequent to preliminary plat approval. Certification of road grade by a NC licensed surveyor shall be required when deemed necessary by the Planning Board or Staff.

71.026 <u>Culverts and Drainage</u>. Culverts shall be of adequate size to discharge storm water from any given area depending upon terrain and location. Minimum culvert size shall be

eighteen (18) inches (may be reduced at the discretion of the Planning Staff) inside diameter and shall be located and installed as recommended by the project engineer or as recommended by the Planning Staff.

71.0261 Culverts may be made of any NCDOT approved material and design and shall be installed on a constant grade of a sufficient degree to insure proper drainage and a minimum danger of becoming clogged with debris or mud.

71.0262 All culverts shall have a minimum cover of twelve (12) inches of well compacted earth. The first six (6) inches of earth surrounding the culvert shall be free of stones larger than two (2) inches square.

71.027 <u>Curve Radius</u>. All curves in county standard roads shall have a radius of no less than thirty five (35) feet.

71.028 <u>Bridges</u>. Proposed bridges which will be part of a county standard road or bridges used by more than one house, townhouse or duplex shall be constructed and maintained in accordance with AASHTO HB-17 and designed to accommodate two (2) lanes of traffic unless a variance for a one (1) lane bridge is granted by the Planning Board. Factors to be considered by the Board in deciding upon such variances are: (1) environmental impact of a one (1) lane bridge as opposed to a two (2) lane bridge; (2) density (number of houses to be served by bridge); (3) traffic flow (one lane bridges should not be placed so as to cause traffic to back up onto a major thoroughfare).

In any event, bridges serving more than one house, townhouse or duplex shall be permitted and constructed to meet NC Department of Transportation specifications, except that the width may be reduced to twenty (20) feet. Confirmation that bridges meet such specifications may be provided by either Department of Transportation engineer or a registered private engineer. In addition, one-lane bridges shall include gravel or paved turnouts on each side of the bridge(s) to provide access to the water body for fire-fighting equipment where feasible. Developers proposing bridges should request an advisory opinion from the Planning Staff to assist in designing appropriate and adequate bridges. Private bridges shall be maintained by the developer or property owners association. Suggested maintenance procedures are found in Appendix I. It is recommended that these or similar procedures be adopted as an annual procedure.

- 71.029 <u>Cul-de-sacs</u>. Turn-around right-of-way width shall be a minimum of one hundred (100)feet in diameter for round-design cul-de-sacs; the travel surface shall be a minimum of seventy (70) feet in diameter. Provided, however, that if terrain prevents construction of a round-design cul-de-sac, "tee" and "y" types of turn-arounds may be constructed; right-of-way shall be forty-five (45)feet in width; travel surface shall be eighteen (18)feet. See Appendix K for drawings.
- 71.030 <u>Turnarounds</u>. County standard roads shall be provided with turnarounds located as near as practical to the first 1000 foot point and each 1000 foot point thereafter, but not to vary by more than 100 feet longer. Road right-of-way shall be established so as to encompass turnarounds.
- 71.031 Property Lines - Concerning County Standard Roads. Roads which are to have a forty-five (45) foot right-of-way may also have the property line located along and with the centerline of the road with a twenty-two and one-half (22 1/2) foot road right-of-way measured from the centerline to each side of the road. If this method is used it shall be clearly indicated on the plats and incorporated in all deed conveyances. If the developer elects, s/he may place property line(s) twenty-two and one-half (22 1/2) feet from the centerline of the road(s) thereby providing a forty-five (45) foot right-of way.

- 71.0311 Property line markers (iron rod, granite, or concrete monument) shall be placed on the side property lines at a point measured twenty-two and one-half (22 1/2) feet from the center of the road where a forty-five (45) foot right-of-way is provided.
- 71.0312 The minimum building set-back distance from the road abutting the front of the property shall be forty (40) feet from the center of a forty-five (45) foot right-of-way. This will place the structure 17 1/2 feet behind the right-of-way line.
- 71.032 <u>Designation of Road Status</u>. All roads shown on the preliminary and final plats shall be clearly noted as to which roads are county standard and which are constructed to meet N.C. Department of Transportation requirements.
 - 71.0321 It is permissible to have both county standard and state approved roads within a subdivision. It is suggested that for a subdivision of substantial size with a main entrance road entering from an existing state road which will have a length of one thousand (1000) feet or more and may be extended in the foreseeable future, the entrance road should be constructed to meet N.C. Department of Transportation standards. This plan is suggested in order to insure mail delivery, state road maintenance and school bus service to a closer proximity of property owners located on county standard roads which may intersect the new public road.
 - 71.0322 Construction of a county standard road intersecting an existing state road with the intention of connecting and serving a new state approved road is prohibited.
- 71.033 <u>Disclosure</u>. The developer shall comply with N.C.G.S.136-102.6 which provides for a Disclosure Statement from the developer to the purchaser setting forth the status (whether public or private) of the road on which the property is located. The disclosure statement shall also fully disclose the party or parties upon whom responsibility for maintenance of such roads shall rest.

SECTION 72. Design Standards for Lots

The lot size, width, depth, shape and orientation, shall be appropriate for the location and terrain of the subdivision and for the type of development and use contemplated.

72.01 Lot Area. (SEE ALSO TABLE 1)

- 72.011 Lots served by public/community water and NPDES sewer shall have an area of at least eight thousand (8000) square feet.
- 72.012 Lots served by NPDES sewer but individual water shall have an area of at least ten thousand (10,000) square feet.
- 72.013 Lots served by individual sewer shall have an area of at least twenty-one thousand, seven hundred eighty (21,780) square feet (one-half acre). These requirements shall be increased on the recommendation of the Appalachian District Health Department based on site investigations or percolation rates and subsoil conditions.
- 72.014 Lots located within drinking water supply watersheds shall comply with the size requirements specified for WS-I, WS-II, WS-III, or WS-IV found in the Watauga County Watershed Protection Ordinances.
- 72.015 Individual lots within townhouse developments or townhome conversions must include an individual dwelling, together with front and rear yards or rights to yards in common areas, but are otherwise exempt from minimum lot area and setback requirements.

TARIF1-	I OT AREA	REQUIREMENTS	

	PUBLIC/COMMUNITY WATER, NPDES & NON-DISCHARGE SEWER SYTEMS	PUBLIC/COMMUNITY WATER, INDIVIDUAL SEWER SYSTEMS	INDIVIDUAL WATER INDIVIDUAL SEWER SYSTEMS	INDIVIDUAL WATER NPDES SEWER SYSTEMS
Minimum Lot area in square feet	8,000	21,780	21,780	10,000
Minimum Lot width in feet	75-average 40-street line**	75-average 40-street line	75-average 40-street line	75-average 40-street line
Minimum lot depth in feet	125-average	125-average	125-average	125-average
Density in units per acres	5.4 (conventional) 6.155 (PUD***)	2 (conventional) 2.261 (PUD***)	2 (conventional) 2.261 (PUD***)	4.3 (conventional) 4.924 (PUD***)

^{**} Street line width for cul-de-sacs may be 30 feet.

NOTES: (1) PUDs served by shared individual sewer systems (see definitions) shall be permitted density of 4.522 units per acre (this figure has 15% roadway deduction built it); density permitted where average cross slope exceeds 30% shall be 4 units per acre.

(2) Minimum lot size requirements may exceed those shown above if subdivision is located in areas of the County affected by the following state and local regulations:

Valle Crucis Historic District Ordinance (9-1-90)

Foscoe-Grandfather Zoning Ordinance (11-6-90)

Watershed Protection Zoning Ordinance (Winklers Creek, Howards Creek, Norris Branch, Flat Top Branch, South, East and Middle Forks New River) (1-1-94)

High Quality Waters (HQW) regulations (Watauga River, Boone Fork Creek, Howards Creek) (8-1-90)

Outstanding Resource Waters (ORW) regulations (Elk Creek) (3-1-89)

- (3) Setback: 15 feet from side and rear property lines; 40 feet from center of 45 foot right-of-way.
- (4) Appalachian District Health Department regulations require that 1 unit = 2 bedrooms for individual sewer systems.
- (5) Minimum lot areas are exclusive of road right-of-way.
- (6) Formula for units per acre: #units divided by total acres. Example: 10 units on 2 acres = 10/2= 5 units per acre.
- (7) Except as set forth in Section 72.06, A residential lot, meeting the minimum standards of this ordinance, or being a lot which was established prior to June 15, 1973, may accommodate a single residence, a duplex, or a single residence and a detached secondary residence such as a garage apartment, provided there are no more than two (2) units.
- 72.02 <u>Lot Width</u>. All lots shall have an average width of seventy-five (75) feet and a minimum width at the street line of forty (40) feet, thirty (30) feet on a cul-de-sac.

Multiply gross area by figures shown here. These figures have 15% deduction for roadways built in. These figures do not apply where the average cross slope is 30% or greater.

- 72.03 Lot Depth. All lots shall have an average depth of at least one hundred twenty-five (125) feet.
- 72.04 <u>Orientation of Lot Lines</u>. Side lot lines are encouraged to be designed substantially at right angles or radial to street lines depending upon terrain.
- 72.05 <u>Panhandle Lots</u>. The Planning Board or Staff may approve panhandle lots where it is impractical to serve an isolated lot by a state or county standard road. The frontage of the panhandle lot shall have a minimum width of thirty-five (35) feet which will provide an access strip between two standard lots to the isolated building site. The area of such strip shall be excluded in computing the lot area and the length of said strip shall not exceed three-hundred (300) feet. If the panhandle widens to seventy (70) feet or more, it shall be included in the acreage calculation.
- 72.06 Access to Lots. All lots within a subdivision shall have direct vehicular access to state or county standard roads, provided however that access to a maximum of three (3) lots (each lot containing no more than one residential unit) may be provided through use of a shared private driveway. A shared private driveway shall not exceed eighteen (18) percent grade, shall be contained within a 20 foot or greater right-of-way, and shall have a 35 foot minimum curve radii. Driveway travel area may be either stoned or paved and shall have a minimum width of ten (10) feet with a vertical clearance of not less than 13 feet 6 inches. The travel area must be designed to support the loads imposed by fire apparatus and provide all weather driving capabilities. Driveways that exceed 1,000 feet in length shall have an approved pullout area with a minimum width of 10 feet and minimum length of 40 feet to allow for two-way traffic. Shared driveways shall be constructed at the time of final plat submission. There shall be no obstructions within the right-of-way of shared driveways. The developer shall record with the Watauga County Register of Deeds an instrument setting forth provisions for maintenance of the shared driveway and shall maintain the driveway at least until such time that the maintenance is assumed by others. The provisions of this subsection are applicable to shared driveways serving more than one subdivision, or a subdivision and property outside of the subdivision. Decisions of the staff may be reviewed by the Planning Board upon written appeal submitted to the Director of Planning and Inspections within thirty (30) days of the staff decision.

72.07 <u>Building Setback Lines</u>. The minimum building setback distance shall be as stipulated in Table 2. Structures subject to setback requirements may be completed without regard to older, more stringent setback requirements found in older subdivisions. Building setbacks shall be measured from the property line to any part of the structure above ground, including eaves and overhangs, but not including walkways or driveway/parking areas. The owner or contractor shall certify compliance with setbacks prior to inspection of the building footings.

TABLE 2 - BUILDING SETBACK REQUIREMENTS

Type of Setback	Amount of Setback
 Distance from center of right-of-way on Highways 321, 421, 221, 105, 194. (includes all frontages of multiple frontage lots) 	80 feet, but shall in all cases be at least 15 feet from the street right-of-way line.
Distance from center of right-of-way on all other streets. (includes all frontages of multiple frontage lots)	45 feet, or 40 feet per Section 71.0312.
3. Distance from cul-de-sac right-of-way.	15 feet
4. Distance from side property line.	15 feet
5. Distance from rear property line.	15 feet

(if rear property line does not front on a road)

6. Distance (horizontal) from a stream, river, or lake.

To be determined by Watauga County Flood Damage Prevention Ordinance or other applicable regulations including but not limited to High Quality Waters, Outstanding Resource Waters, and Watershed Protection

7. <u>Pre-existing Situations</u>. Setback requirements contained herein are not applicable to structures and lot lines which pre-existed this ordinance and/or pre-existed the subdivision of the land upon which the structures are located. The setbacks contained herein shall apply to any new or rebuilt structures located on the subject land.

SECTION 73. Design Standards for Easements.

Easements shall be provided as follows:

73.01 <u>Utility Easements</u>. Easements for underground or above ground utilities shall be provided where necessary across lots or preferably centered on rear or side lot lines and shall be at least ten (10) feet in width.

73.02 <u>Drainage Easements</u>. Where a subdivision is traversed by a stream or drainage way, a minimum easement of fifteen (15) feet shall be provided conforming to the lines of such stream.

ARTICLE VIII - PLANNED UNIT DEVELOPMENT

SECTION 80. <u>Definition.</u>

A "planned unit development" (PUD) is a tract of land under single, corporate, firm, partnership, or association ownership which is planned and developed as an integral unit. It is established in a single development operation or a definitely programmed series of development operations according to an approved master development plan and a preliminary site plan.

SECTION 81. Purpose.

It is the objective of this Article to encourage PUD proposals that exhibit such special qualities or concepts that they may deviate from standard ordinance requirements. These regulations are established in order that each PUD proposal will be evaluated on its own merits. It is recognized that some proposals or concepts will be more successful than others and the approval of a specific proposal in one situation does not mean that a similar proposal would be acceptable in other circumstances. It is also recognized that only through ingenuity, imagination, and high quality design can residential or commercial developments be produced which are in keeping with the intent of this article but which are not constrained by the strict application of conventional use and dimensional requirements of the subdivision regulations.

A Voluntary Alternate Procedure

Use of the PUD procedure is not mandatory for the development of any site or area. Rather, this process will provide a voluntary alternate development procedure which has one or more of the advantages listed below.

a) Permit creative approaches to the development of residential or commercial land, reflecting changes in the technology of land development.

- b) Accomplish a more desirable environment than would otherwise be possible, by providing for a variety of housing types, designs and arrangements.
- Provide for an efficient use of land which can result in smaller networks of utilities and streets and reduce development costs.
- d) Enhance the appearance of neighborhoods through the preservation of natural features, and the provision of recreational and open space areas.
- e) Provide an opportunity for new approaches to home ownership.
- f) Provide an environment of stable character compatible with surrounding residential and natural areas.

81.01 Minimum Requirements.

- a) The normal lot size, setbacks and frontage requirements are hereby waived for lots or building sites within the planned unit development, provided that the spirit and intent of this article are complied with in the total development plan, as determined by the Planning Board. Compliance with standard subdivision setback requirements the buffering and screening requirements found in Appendix J along the perimeter of a PUD is required. The Planning Board shall exercise ultimate discretion as to whether the total development plan does comply with the spirit and intent of this section.
- b) Height limitations: All buildings shall comply with the Watauga County Ordinance to Govern the Height of Structures or the NC Ridge Law, whichever is applicable.
- c) All streets providing access to a PUD and streets within a PUD shall be constructed to at least County standards regarding right-of-way and width, and must be paved.
- d) Every dwelling unit shall have access to a public or private street, walkway or other area dedicated to common use, and there shall be provision for adequate vehicular circulation to all development properties, in order to ensure acceptable levels of access for emergency vehicles.
- e) Every planned unit development shall provide at least two (2) off-street parking spaces per dwelling unit and commercial/office parking and loading space according to the following schedule.
 - 1. Parking space for commercial/office shall consist of one (1) off-street parking space for each two hundred (200) square feet of gross floor area for operations designed to attract and serve customers and clients on the premises; one (1) space for each four hundred (400) square feet of gross floor area for operations designed to attract little or no customer or client traffic other than employees of the operation; one and one half (1.5) spaces per bedroom for hotels, motels, and inns; one and one half (1.5) spaces per three (3) employees for industrial and warehouse uses.
 - 2. Parking spaces shall be a minimum of nine feet by eighteen feet (9' x 18') in size.
 - 3. Loading/unloading space for commercial/ office uses shall consist of one (1) space at least three hundred (300) square feet in size for each five thousand (5000) square feet of gross floor area.
 - 4. Parking and loading areas for all multi-unit buildings shall be accessible to fire department apparatus through the use of fire lanes or other means of access approved by the County Fire Marshal /Emergency Management Office.

- g) Grading and erosion control shall be undertaken in accordance with Section 70.12.
- 81.02 <u>Land Development Standards</u>. Subject to the provisions set forth herein, residential, office, commercial, or mixed use PUD's are permitted uses. Common land must be an essential element of the PUD, provided in lieu of standard individual lots. A minimum of thirty three percent (33%) of the total land area must be dedicated permanent green space. Road and parking areas are not included in common land for purposes of this subsection.
 - 81.021 <u>Residential Uses</u>. Residential units within a PUD may include single family detached or attached units, townhouse developments, garden apartments, patio homes, and other type residential units. Condominium, cooperative, individual, municipal, or any other type of ownership development may be recorded, and the plan shall be approved as a preliminary and final plat according to the requirements of the subdivision regulations.
 - 81.022 <u>Non-Residential Uses</u>. Non-residential uses (commercial and office) within residential PUD's shall not constitute the primary use in the PUD, and non-residential uses shall be carefully designed to complement the residential uses within the PUD. Commercial/office PUD's are permitted, and are subject to the same requirements as residential PUD's including Subsection 81.021 above.
 - 81.023 <u>Privacy</u>. Each development shall provide reasonable visual and acoustical privacy for all dwelling units. Fences, insulation, walkways, barriers, and landscaping shall be used, as appropriate, for the protection and aesthetic enhancement of property and the privacy of its occupants.
 - 81.024 <u>Perimeter Requirements</u>. If topographical or other barriers within two hundred (200) feet of the development do not provide reasonable privacy for existing uses adjacent to the development, the Planning Board may require that structures located on the perimeter of the development be well screened in a manner which is approved by the Planning Board. If screening is required, the standards of Appendix J shall apply.
- 81.03 <u>Density</u>. The density which may be constructed within the Planned Unit Development shall be determined by dividing the gross project area minus fifteen percent (15%) of the total (to account for roadways) by the required lot area per unit which is required on Table 1 for conventional subdivisions, and modified by the increases in density permitted under this Section. Density (units per acre) may be increased (see Table 1) if the character of the development and/or amenities incorporated in the development warrant such increases provided that in no case shall the density increase cause the density of the Planned Unit Development to be more than thirty-three percent (33%) in excess of the density which would be achieved under standard subdivision regulations.
 - 81.031 <u>Limits Upon Density Increases</u>. If the Planning Board finds that any of the following conditions would be created by an increase in density, it may either deny an application for increase in density, or limit the increase in density by an amount sufficient to avoid the creation of any of the following conditions:
 - a) Inconvenient or unsafe access to the development.
 - b) Traffic congestion in streets adjoining the development.
 - c) An excessive burden imposed on parks, recreational areas, schools, and other public facilities which serve or are proposed to serve the development.
 - 81.032 <u>Denial of Density Increases</u>. The increases in density shall not apply where the average cross slope is thirty (30) percent or greater. See appendix H for method of determining average cross slope.

81.04 <u>Conveyance and Maintenance of Common Land</u>. Conveyance and maintenance of common land, common elements, open green space, recreational areas and other facilities owned in common shall be in accordance with the Unit Ownership Act (Chapter 47-A of the North Carolina General Statutes), the Condominium Act (Chapter 47-C), the Planned Community Act (Chapter 47-F) and/or any other applicable state or federal law.

81.05 <u>Improvements</u>

81.051 <u>Circulation Facilities</u>. The arrangement of public and common ways for pedestrian and vehicular circulation in relation to other existing or planned streets in the area, together with provisions for street improvements, shall be in compliance with standards set forth in Subsections 71.023 and 71.024 above (unless a variance for one lane traffic has been granted). Upon application by the developer and good cause shown, the Planning Board may permit changes or alterations of such standards which are consistent with the spirit and intent of this section.

81.052 Utilities. Whenever reasonably possible, all Planned Unit Developments shall provide for underground installation of utilities (including electricity and telephone) in both public ways and private extensions thereof. Provisions shall be made for acceptable design and construction of storm water facilities including grading, gutters, piping, treatment of turf to handle storm waters and erosion prevention. Utilities and maintenance of facilities shall be in accordance with the requirements and regulations of the appropriate governmental authority having jurisdiction thereof.

A planned unit development application shall not be approved unless adequate assurance is given that public or community water and sanitary sewer service will be available, except that upon application by the developer and good cause shown, the Planning Board may modify or waive this requirement provided such action is consistent with the spirit and intent of this section.

81.053 <u>Pedestrian Circulation</u>. Any pedestrian circulation system and its related walkways shall be insulated as completely and as reasonably as possible from the vehicular street system in order to provide separation of pedestrian and vehicular movement. This shall include where deemed to be necessary by the Planning Board pedestrian underpass or overpass in the vicinity of schools, playgrounds, local shopping areas, and other neighborhood uses which generate a considerable amount of pedestrian traffic.

81.06 <u>PUD Reviewed As Subdivision</u>

It is the intent of this regulation that subdivision review under these regulations be carried out as an integral part of the review of a Planned Unit Development under the Section. The plans required under this Section must be submitted in a form which substantially will satisfy requirements of these regulations for the preliminary and final plat approvals. The plans may also be subject to review by the County Board of Adjustment if the PUD is proposed in a zoned area. Approval of a Conditional Use Permit for a PUD by the Board of Adjustment shall constitute preliminary plat approval; Planning Board approval of preliminary plat(s) is not required. The Planning Board shall approve all final plats. The Planning Staff has the authority to approve final plats consisting of up to ten (10)lots or buildings. The Planning Board shall approve all other final plats.

81.061 <u>Phased Developments</u>. If the proposed PUD is to be developed in phases, the developer shall submit a master plan as specified in Section 64 of this Ordinance.

81.062 <u>Advisory Opinion</u>. Prior to formal master plan or a preliminary plat submission, the developer is encouraged to submit a sketch plan of the PUD to the Planning Staff in order to obtain an advisory opinion of the project's feasibility.

SECTION 82. Affordable Housing PUD.

It is the objective of this section to encourage the provision of housing that is affordable to low and moderate income households. These regulations are established in support of Watauga County's adopted Affordable Workforce Housing policy (See Appendix "L") and provide a voluntary alternative procedure to encourage development of housing affordable to all income levels, particularly first time home buyers.

The following are definitions of the words or terms utilized in this Section:

Affordable Dwelling Unit. A dwelling unit that is offered for sale or rent at a total monthly mortgage or rental price (including utilities) which is no greater than 1/12 of 30% of the Area Median Income as established annually by the United Stated Department of Housing and Urban Development, adjusted for assumed household size based on unit size. The assumed household size shall be (2) persons in a one bedroom unit, (3) persons in a two bedroom unit, and (4) persons in units containing three or more bedrooms.

Affordable Housing PUD. A Planned Unit Development, as defined by Section 80., in which 51% or more of the included dwelling units meet the definition of an Affordable Dwelling Unit.

82.01 <u>Minimum Requirements.</u>

The minimum requirements for development of an Affordable Housing PUD shall be as established in Section 81.01, with the exception of the following:

- a.) Streets within an Affordable Housing PUD shall be constructed in accordance with Section 71.023. The right-of- way shall not be less than thirty (30) feet.
- b.) Affordable Dwelling Units within an Affordable Housing PUD shall provide one (1) off-street parking space per unit.
- c.) When an Affordable Housing PUD contains both Affordable Dwelling Units and market rate housing, the Affordable Dwelling Units shall be intermixed with the market rate units.
- d.) When an Affordable Housing PUD contains both Affordable Dwelling Units and market rate housing, the general exterior design and appearance of the Affordable Dwelling Units shall be compatible with the market rate units.

82.02 Land Development Standards.

The land development standards for an Affordable Housing PUD shall be as established in Section 81.02.

82.03 Density.

The density which may be constructed within an Affordable Housing PUD shall be determined by the capacity of the proposed water and sewer systems, provided that the proposed density does not result in the any of the following conditions:

- a.) Inconvenient or unsafe access to the development.
- b.) Traffic congestion in the streets adjoining the development.
- c.) An excessive burden imposed on parks, recreation areas, schools and other public facilities which serve or are proposed to serve the development.

82.04 Conveyance and Maintenance of Common Land.

Conveyance and maintenance of common land within an Affordable Housing PUD shall be as established in Section 81.04.

82.05 Improvements.

Required improvements within an Affordable Housing PUD shall be as established in Section 81.05.

82.06 Procedure.

Applications for an Affordable Housing PUD shall be reviewed by Planning Board or Board of Adjustment in accordance with Section 81.06. In addition:

- a.) Applications containing Affordable Dwelling Units shall be processed with priority over others.
- b.) Highest priority for processing shall be given to applications involving partnerships with a community land trust or other non-profit organization responsible for ensuring long-term retention of affordable housing.
- c.) The County shall waive review fees associated with Affordable Housing PUDs meeting the criteria established herein.
- d.) If market rate housing units are included within an Affordable Housing PUD constructed in phases or over a time period exceeding 12 months, a proportional amount of Affordable Dwelling Units must be completed concurrently with the market rate housing units.
- e.) An agreement in a form approved by the County must be recorded with the Register of Deeds requiring Affordable Dwelling Units which are provided under this section to remain as affordable housing for the life of the project. This agreement shall be a covenant running with the land, binding on the assigns, heirs and successors of the applicant.

ARTICLE IX - INSTALLATION OF PERMANENT REFERENCE POINTS AND IMPROVEMENTS

SECTION 90. PERMANENT REFERENCE POINTS.

Prior to the approval of the final plat, permanent reference points shall have been placed in accordance with N.C.G.S. 89C and N.C.G.S. 47-30, which provide regulations for surveyors for the mapping of subdivisions. Additionally, the following requirements shall be met:

- 90.01 <u>Block Tie Lines</u>. Each block shall have adequate tie line(s) showing bearing and distance between one established point on each side of the road.
- 90.02 <u>Certificate</u>. A certificate signed by the surveyor meeting the requirements of N.C.G.S. 47-30 et. seq. for proof upon oath that the plat is in all respects correct, written as shown in Subsection 65.032.

SECTION 91. Installation of Improvements.

Prior to the approval of the final plat, the subdivider shall have complied with the following requirements.

91.01 <u>Streets and Storm Drainage Facilities</u>. All streets and storm drainage facilities in the subdivision shall be constructed in accordance with specifications and standards of the State Department of Transportation, Division of Highways, or the Watauga County Road Standards.

- 91.02 <u>Water Lines</u>. Where public water is reasonably accessible, the subdivider shall connect with the public supply and shall provide water mains and a suitable water connection to each lot. Where a public water supply is not reasonably accessible, the subdivider may provide for connection to a community system, establishment of a new public or community system, or for shared or individual wells. Water source shall be noted on the final plat.
- 91.03 Sanitary Sewers. Where a public sanitary sewer system is reasonably accessible, the subdivider shall connect with the public system and shall provide a connection for each lot. Where a public sanitary sewer system is not accessible, the subdivider may provide for connection to an existing private system, establishment of a new private system, or for shared or individual septic systems. Sewage disposal method shall be noted on the final plat.
- 91.04 <u>Installation at time of Final Plat</u>. In the event that any public or community utilities are not installed at the time of final plat approval, bond or other security guarantee may be required by the Planning Board as specified in Section 92.

SECTION 92. Deferment of Improvements.

Where it is in the best interest of all parties concerned to defer the installation or completion of some required improvement, the Planning Board may approve the final plat if the subdivider posts a bond with surety or other guarantees satisfactory to the County Commissioners in an amount equal to the estimated cost of the deferred improvements plus twenty (20) percent. Such guarantees shall assure either the performance of the specified work or payment of the specified sum to the County if such improvements have not been installed within the time specified on the final plat. At least fifty percent (50%) of the required improvements shall be completed prior to submission of a request for approval of a performance guarantee by a subdivider.

ARTICLE X - REGULATION OF MULTI-UNIT STRUCTURES

SECTION 100. Definition.

A "multi-unit" structure is a building containing three (3) or more separate and independent dwellings, offices, or commercial establishments (excluding hotels/motels). This definition shall apply whether the building and/or individual units contained within are for sale, lease, or rent.

An "Affordable Housing Multi-Unit Structure" is a multi-unit structure containing at least (3) dwelling units, 51% or more of which are offered for sale or rent at a total monthly mortgage or rental price (including utilities) which is no greater than 1/12 of 30% of the Area Median Income as established annually by the United Stated Department of Housing and Urban Development, adjusted for assumed household size based on unit size. The assumed household size shall be (2) persons in a one bedroom unit, (3) persons in a two bedroom unit, and (4) persons in units containing three or more bedrooms.

SECTION 101. Purpose.

The purpose of this article is to provide for a site plan review of multi-unit structures in order to regulate density, parking/loading, building setbacks, and other public health, safety, and general welfare concerns.

SECTION 102. Application of Article.

This Article shall apply to any multi-unit construction which consists of one (1) building only. Any multi-unit development consisting of two (2) or more building sites or any townhouse development regardless of the number of buildings, shall comply with Article VIII (Planned Unit Development) of this Ordinance, including phased developments where each phase consists of one (1) building only.

SECTION 103. Standards of Design.

The developer shall observe the following standards of design.

103.01 Density.

The number of units per acre allowed shall depend upon the availability of public/community water and sewer facilities, and shall be determined as described in Subsection 81.03 and depicted on Table 1. If no roadway is to be constructed, the same method of calculating density shall be used, except that the gross area will not be required to be reduced by fifteen (15) percent. A minimum of thirty three percent (33%) of the total land area must be dedicated permanent green space

For Affordable Housing Multi-Unit Structures, the number of units per acre allowed shall depend upon the capacity of proposed water and sewer system(s), provided that the proposed density does not result in the any of the following conditions:

- a.) Inconvenient or unsafe access to the development.
- b.) Traffic congestion in the streets adjoining the development.
- c.) An excessive burden imposed on parks, recreation areas, schools and other public facilities which serve or are proposed to serve the development.

103.02 Off-Street Parking/Loading.

The provisions of Subsection 81.01 (e) shall apply. At a minimum, parking areas shall be graveled.

For Affordable Multi-Unit Structures, one (1) required off-street parking space may be eliminated for each Affordable Dwelling Unit provided. Additional parking reductions may be allowed when development:

- a.) Is an adaptive re-use of previously developed property, or
- b.) Is located within 1 mile of Appalachian State University or other major employment center, or
- c.) Is located on an established AppalCart Route, or
- d.) Has transit service or other acceptable alternative transportation provided by the developer.

103.03 Streets and Private Drives.

All multi-unit structures shall front on a state maintained road or a county standard road as defined in this Ordinance. A private drive may be used to provide access to one three (3) unit structure.

103.04 Height Requirements.

All multi-unit structures shall comply with the Ordinance Governing the Height of Structures in Watauga County or the North Carolina Ridge Law, whichever is applicable. Building Height will be determined by the Watauga County Building Inspector.

103.05 <u>Building Setback Requirements</u>.

Building setbacks shall conform with Table 2 (Subsection 72.017), unless superseded by Appendix J.

103.06 Utilities.

Developers of multi-unit structures are encouraged to provide public/community water and sewer facilities whenever feasible. Developers are also encouraged to provide underground electric and telephone lines where feasible.

103.07 Buffers.

It is the intent of this ordinance to promote high quality multi-unit developments which do not create a nuisance, aesthetic or otherwise, for existing adjacent residential areas. Therefore, the Planning Board or Staff may require planted buffer(s) in order to prevent such nuisance. If a buffer is required, the provisions of Appendix J shall apply. A Staff decision to require a buffer is subject to review by the Planning Board upon written appeal submitted to the Director of Planning and Inspections within thirty (30) days of the staff decision.

SECTION 104. Submission of Site Plans.

Developers of proposed multi-unit structures which will be regulated by this Article shall submit a site plan to the Planning Staff. If the proposed structure contains ten (10) or less units, the Staff shall approve or disapprove said plan. If the proposed structure contains eleven (11) or more units, or the developer is requesting a variance, the Planning Board shall approve or disapprove said plan. Construction may begin upon such approval. Site plans shall show how the requirements of Section 103 will be met. Specifically, site plans shall include as applicable:

- 104.01 A sketch vicinity map showing the relationship of the proposed development with the surrounding area.
- The location of existing and platted property lines, streets, buildings, water courses, transmission lines, sewers, bridges, culverts, and drain pipes, water mains, city and county line (if adjoining) and any public utility easements.
- 104.03 Boundaries of the tract shown with distances and approximate acreage.
- 104.04 Names of adjoining property owners or subdivisions.
- 104.05 Zoning classification, if any, both on the land to be developed and on adjoining land.
- 104.06 Proposed streets, street names, rights-of-way, roadway widths, approximate grades and proposed drainage facilities.
- 104.07 Other proposed rights-of-way or easements showing locations, widths and purposes.
- 104.08 Proposed building set back lines.
- 104.09 Proposed utility layouts (sewer, water, electricity showing connections to existing systems or plans for central water system or package sewage system, or designation for individual water and sewage.
- 104.10 Proposed parks, open spaces, or any other public areas.
- 104.11 Name of owner, developer, engineer and registered surveyor.

- 104.12 Title, date, north point and graphic scale.
- 104.13 When an area covered by the plan includes or abuts a water area (stream, river or lake) the following additional information is required:
 - 104.131 Relationship with floodway and flood plain as delineated by the county floodway boundary and flood insurance rate maps.
 - 104.132 Any proposed dock lines beyond which no dock structure may be constructed.
 - 104.133 Methods of providing ingress and egress from uplands to water area.
 - 104.134 Names of the owners of the water area.

104.14 A soil erosion control plan shall be submitted along with the site plan if required by ordinance or statute. Grading and erosion control shall be undertaken in accordance with Section 70.12.

SECTION 105. Inspections.

Prior to issuance of an Inspection Certificate for a final building inspection, the Planning Staff shall conduct a site inspection to assure that the multi-unit structure meets the requirements of this Article. The developer of a multi-unit structure shall pay an inspection fee (in addition to purchase of a building permit) in the same amount per structure as is assessed for Planned Unit Developments.

ARTICLE XI - VARIANCES

Where, because of topographical or other conditions peculiar to the site, or as otherwise specified in this ordinance (Sections 70.05, 70.012, 71.025, 71.028), strict adherence to the provisions of this ordinance would cause an unnecessary hardship, the Planning Board may authorize a variance, if such variance can be made without destroying the intent of this ordinance. The Planning Board shall make written findings which either supports the granting of the variance or which specify why the variance should not be granted. All requests for variances must be made in writing by the developer or by the affected property owner. All requests for variance from setbacks shall be accompanied by a surveyed drawing showing property lines, right-of-way lines, existing structures, and proposed structures.

A variance may also be proper when environmental concerns are viewed in light of the spirit and intent of the planning ordinances. Such request may be made by the applicant or any member of the planning board. Variances will not ordinarily be granted if the special circumstances on which the applicant relies are a result of the actions of the applicant or owner or previous owners.

Reasonable conditions may be imposed in connection with a variance as deemed necessary to protect the best interests of the surrounding property or neighborhood, and otherwise secure the purpose and requirement of this chapter.

When unnecessary hardships would result from strict application of the ordinance, upon application by an aggrieved party with standing, the Planning Board may hold a hearing pursuant to NCGS §160A-388 (a2) and may grant variances to the provisions of the ordinance in accordance with the standards and procedures established in NCGS §160A-388(d), and as established by County policy.

ARTICLE XII - PENALTIES

SECTION 120. Building Permits

No permits for any building or structures will be issued upon any land requiring approval as a subdivision under the conditions set forth herein, unless a final plat is recorded, except as set forth elsewhere in this ordinance.

SECTION 121. Misdemeanor.

It shall be a violation of N.C.G.S.153A-334, if a person who is the owner or the agent of the owner of land located within the territorial jurisdiction of this subdivision ordinance, subdivides his land in violation of the ordinance or transfers or sells land by reference to, exhibition of, or any other use of a plat showing such subdivision before the plat has been properly approved under this ordinance and recorded in the Office of the Register of Deeds. Such violation shall be a Class 1 misdemeanor.

- The description by metes and bounds in the instrument of transfer or other document used in the process of selling or transferring land does not exempt the transaction from this penalty.
- The provisions of this section shall not prohibit any owner or its agent from entering into contracts to sell or lease by reference to an approved preliminary plat for which a final plat has not yet been properly approved under this ordinance or recorded with the Register of Deeds, provided the contract complies with the provisions of NCGS 153A-334(b) or (c).

SECTION 122. Injunctive Relief and Other Equitable Remedies.

The County may bring an action for injunction and order abatement for any illegal subdivision, or transfer, conveyance or sale of land therein and the Court shall, upon appropriate findings, issue an injunction and order requiring the offending party to comply with this subdivision ordinance, under N.C.G.S.153A-123(e). This ordinance may also be enforced by other appropriate equitable remedies issued from a court of competent jurisdiction under N.C.G.S.153A-123(d).

SECTION 123. Civil Penalties.

In lieu of or in addition to the criminal penalties set forth above, a subdivider or other person violating this ordinance may be subject to a civil penalty pursuant to N.C.G.S.153A-123 of not more than \$500.00. Each day the individual is in violation of this ordinance shall be considered a separate offense. Prior to assessing a civil penalty, the County shall give notice to the offending party and a period of not less than ten (10) days to cure the violation. Once notice of the initial violation is given to the offending party, it shall not be necessary for subsequent notice to be given for subsequent days in which the offending party is in violation of this ordinance. If the offending party does not pay such penalty within thirty (30) days of notification of the assessment, it may be recovered by the County in a civil action in the nature of a debt. The offending party may contest said penalty in the court of appropriate jurisdiction.

SECTION 124. Appellate Procedure. Appeals.

Any action taken by the Watauga County Planning Board pursuant to this ordinance adverse to any party with standing to contest said decision, may be taken to the Watauga County Board of Commissioners within thirty (30) days of the date of the decision by submitting written notice of appeal to the Watauga County Manager's Office. The notice of appeal shall state the grounds for the appeal with specificity. The County Manager shall schedule a hearing for the next regular Board of County Commissioners meeting (provided the appeal is received prior to the meeting agenda deadline) and notify the appellant of this meeting. The Board of County Commissioners shall conduct a *de novo* review and render a decision affirming, reversing, remanding or modifying the decision of the Planning Board.

Any action taken by the Ordinance Administrator pursuant to this ordinance adverse to any party with standing to contest said decision, may be taken by giving notice of appeal in writing to the Ordinance Administrator and the Clerk to the Board of Commissioners within thirty (30) days following issuance of the final order. The Board of Adjustment shall hear an appeal within a reasonable time and may affirm, modify and affirm, or reverse the order.

A decision of the Watauga County Planning Board or the Board of Commissioners on the appellants appeal may be appealed to the Watauga County Superior Court by the appellant. Such appeal shall be in the nature of a petition for certiorari and must be filed within thirty (30) days of the date of the decision of either Board.

Nothing in this section shall be deemed to amend or replace any appeals procedure set forth more specifically under any specific provision of this ordinance.

Any action taken by the Watauga County Planning Board pursuant to this ordinance adverse to any party with standing to contest said decision may be taken to the Superior Court of Watauga County, pursuant to NC General Statute 153A-336, within thirty (30) days of the decision.

ARTICLE XIII - AMENDMENTS

SECTION 130. Amendment Procedure.

This ordinance may be amended from time to time by the Board of County Commissioners as herein specified, but no amendment shall become effective unless it shall have been proposed by or shall have been submitted to the Planning Board for review and recommendation. The Planning Board shall have thirty (30) days within which to submit its report. If the Planning Board fails to submit a report within the specified time, it shall be deemed to have recommended approval of the amendment.

Should any Federal or State regulation or statute incorporated herein by reference or otherwise referred to herein, be changed or amended, or should either require or mandate a different procedure or change or impose new, different or additional requirements, then, in that event, this ordinance shall be deemed to have been amended without further action to have complied with such new, additional or amended requirements.

APPENDIX A

GUIDE FOR SUB-DIVISION DEVELOPMENT IN WATAUGA COUNTY

- 1. Evaluate your property for either sub-dividing or planned unit development (resorts, clusters, timeshares, condominiums, townhouses, apartments, etc.) suitability.
- 2. Evaluate your capital outlay for road(s) and other improvement and environmental protection measures.
- 3. Consult the Department of Planning and Inspections at (828)265-8043 to ascertain the legal aspects and requirements for any such projects.
- 4. Consult a licensed surveyor and/or professional engineer for project drawings and layout.
- 5. Maintain close contact with those persons contracted for the planning phase of the project so as to have a working knowledge of the project.
- 6. Solicit bids and/or contract a grading contractor to complete all planned construction.
- 7. The developer will be responsible for environmental protection measures during development and also will be financially responsible for all work on the project.
- 8. Present a finished development that complies with all local and state ordinances concerning land use and also one that is appealing to the consumer.
- 9. In working with the Watauga County Ordinance to Govern Subdivisions and Multi-Unit Structures, the Watauga County Soil Erosion and Sedimentation Control Ordinance and the Watauga County Building Inspectors and Fire Marshal, those persons responsible for each area will assist you in the construction stages of development.
- 10. Obtain copies of the following additional Ordinances from the Department of Planning and Inspections as needed:

Flood Damage Prevention Ordinance.

N.C. Ridge Law.

Ordinance to Govern the Height of Structures.

Mobile Home Parks Ordinance.

Subdivision Regulations for Recreational Vehicle Parks.

Valle Crucis Historic District Ordinance.

Foscoe Grandfather Zoning Ordinance.

Watershed Protection Zoning Ordinance.

Watershed Protection Ordinance for Pond Creek.

APPENDIX B

GUIDELINES FOR DEVELOPING EROSION AND SEDIMENT CONTROL PLANS FOR WATAUGA COUNTY, NORTH CAROLINA

I. INTRODUCTION

Extensive amounts of sediment are produced from grading streets and roads in the mountain sections of North Carolina when erosion control measures are not properly designed and installed. Irreversible damage to land, streams and lakes is occurring from acceleration of development in this area. This is offered as a minimal guideline, but the developer must keep in mind that the Sediment and Pollution Control Act and the Watauga County Soil Erosion and Sedimentation Control Ordinance are performance oriented and s/he must do whatever is necessary to prevent off-site damage.

This guide is developed to assist planners and developers to protect land and streams from sedimentation as required by the Watauga County Soil Erosion and Sedimentation Control Ordinance.

The Ordinance requires that an erosion control plan be prepared and its measures installed where one-half acre or more is disturbed by grading. This also applies to all subdivision roads and any land disturbing activity which causes off-site erosion damage regardless of acreage.

The practices in this guide, when properly installed and maintained, are methods used in the past that have minimized erosion and sedimentation and meet the mandatory standards required by the Sedimentation Pollution Control Act of 1973 and the Watauga County Soil Erosion and Sedimentation Control Ordinance. The mandatory standards are listed on the following page.

II. MANDATORY STANDARDS FOR LAND DISTURBING ACTIVITY

No land disturbing activity subject to this article shall be undertaken except in accordance with the following mandatory requirements:

a. Buffer Zone

- (1) No land-disturbing activity during periods of construction or improvement to land shall be permitted in proximity to a lake or natural watercourse unless a buffer zone is provided along the margin of the watercourse of sufficient width to confine visible siltation within the twenty-five percent (25%) of the buffer zone nearest the land-disturbing activity. Waters that have been classified as trout waters by the Environmental Management Commission shall have an undisturbed buffer zone 25 feet wide or of sufficient width to confine visible siltation within the twenty-five (25%) of the buffer zone nearest the land-disturbing activity, whichever is greater. Provided, however, that the county may approve plans which include land-disturbing activity along trout waters when the duration of said disturbance would be temporary and the extent of said disturbance would be minimal. This subdivision shall not apply to a land-disturbing activity in connection with the construction of facilities to be located on, over, or under a lake or natural watercourse.
- (2) Unless otherwise provided, the width of a buffer zone is measured from the edge of the water to the nearest edge of the disturbed area, with the 25 percent of the strip nearer the land-disturbing activity containing natural or artificial means of confining visible siltation.
- (3) The 25 foot minimum width for an undisturbed buffer zone adjacent to designated trout waters shall be measured horizontally from the top of the bank.
- (4) Where a temporary and minimal disturbance is permitted as an exception by Section 7(a)(1) of this ordinance, land-disturbing activities in the buffer zone adjacent to designated trout waters shall be

limited to a maximum of 10% of the total length of the buffer zone within the tract to be distributed such that there is not more than 100 linear feet of disturbance in each 1000 linear feet of buffer zone. Larger areas may be disturbed with the written approval of the Director.

- (5) No land-disturbing activity shall be undertaken with a buffer zone adjacent to designated trout waters that will cause adverse temperature fluctuations, as set forth in 15A NCAC 2B.0211 "Fresh Surface Water Classification and Standards", in these waters.
- a. Graded Slopes and Fills The angle for graded slopes and fills shall be no greater than the angle which can be retained by vegetative cover or other adequate erosion control devices or structures. In any event, The grading plan and specifications controlling execution of land-disturbing activities shall adhere to the following standards:
 - A. Maximum cut slopes shall be 2H: 1V.
 - B. Maximum fill slopes shall be 2H: 1V.

Innovative designs exceeding the slope standards specified herein may be approved when accompanied by a site-specific subsurface investigation, report and recommendation performed by a registered professional engineer competent in geotechnical engineering. In any event, all grades shall be sloped to drain surface water away from buildings, pavements, slopes and structures.

Slopes left exposed will, within 15 working days or 30 calendar days of completion of any phase of grading, whichever period is shorter, be planted or otherwise provided with ground cover, devices, or structures sufficient to restrain erosion.

- b. Ground Cover Whenever land-disturbing activity is undertaken on a tract comprising more than one-half acre, if more than one-half acre is uncovered, the person conducting the land-disturbing activity shall install such sedimentation and erosion control devices and practices as are sufficient to retain the sediment generated by the land-disturbing activity within the boundaries of the tract during construction upon and development of said tract, and shall plant or otherwise provide a permanent ground cover sufficient to restrain erosion after completion of construction or development. Except as provided in Section III (b)(5) of this ordinance, provisions for a ground cover sufficient to restrain erosion must be accomplished within 15 working days or 90 calendar days following completion of construction or development whichever period is shorter.
- c. <u>Prior Plan Approval</u> No person shall initiate any land-disturbing activity on a tract if more than one-half acre is to be uncovered unless, thirty or more days prior to initiating the activity, an erosion and sedimentation control plan for such activity is filed with and approved by Watauga County, or unless for land-disturbing activity or more than a half acre but less than an acre the requirement for such plan had been waived as specified in Section 17. The County will attempt to review plans as quickly as possible. The initiation of land-disturbing activities shall not be restricted when the plan is approved and permit issued in less than 30 days.

III. DESIGN AND PERFORMANCE STANDARD

- a. Except as provided in Section 8(b)(2) of this ordinance erosion and sedimentation control measures, structures, and devices shall be so planned, designed, and constructed as to provide protection from the calculated maximum peak rate of runoff from the 10-year storm. Runoff rates shall be calculated using the procedures in the USDA, Soil Conservation Service's "National Engineering Field Manual for Conservation Practices", or other acceptable calculation procedures.
- In High Quality Water (HQW) zones the following design standards shall apply:

- (1) Uncovered areas in HQW zones shall be limited at any time to a maximum total area within the boundaries of the tract of 20 acres. Only the portion of the land-disturbing activity within a HQW zone shall be governed by this section. Larger areas may be uncovered within the boundaries of the tract with the written approval of the Director.
- (2) Erosion and sedimentation control measures, structures, and devices within HQW zones shall be so planned, designed and constructed to provide protection from the run off of the 25-year storm which produces the maximum peak rate of run off as calculated according to procedures in the United States Department of Agriculture Soil Conservation Service's "National Engineering Field Manual for Conservation Practices" or according to procedures adopted by any other agency of this state or the United States or any generally recognized organization or association.
- (3) Sediment basins within HQW zones shall be designed and constructed such that the basin will have a settling efficiency of at least 70% for the 40 micron (0.04 mm) size soil particle transported into the basin by the runoff of that 2-year storm which produces the maximum peak rate of runoff as calculated according to procedures in the United States Department of Agriculture Soil Conservation Service's "National Engineering Field Manual for Conservation Practices" or according to procedures adopted by any other agency of this state or the United States or any generally recognized organization or association.
- (4) Newly constructed open channels in HQW zones shall be designed and constructed with side slopes no steeper than 2 horizontal to 1 vertical if a vegetative cover is used for stabilization unless soil conditions permit a steeper slope or where the slopes are stabilized by using mechanical devices, structural devices or other acceptable ditch liners. In any event, the angle for side slopes shall be sufficient to restrain accelerated erosion.
- (5) Ground cover sufficient to restrain erosion must be provided for any portion of a land-disturbing activity in a HQW zone within 15 working days or 60 calendar days following completion of construction or development, whichever period is shorter.

IV. PLANNING AND DESIGN CONSIDERATIONS TO CONTROL EROSION AND SEDIMENTATION

The following list of considerations, activities, and techniques of development within Watauga County should all be taken into account during the planning phase of a development:

- 1. Reducing the Potential for Off-site Sediment Damage
- 2. Location of Roads
- 3. Soil Types and Properties
- Buffer Zones
- 5. Construction Techniques
- 6. Sequence of Construction and Time of Soil Exposure
- 7. Seasonal Construction Scheduling
- 8. Clearing and Grubbing
- 9. Stream Crossings and Stream Protection
- 10. Road Grades and Side Ditches
- 11. Road Cut & Fill Slopes
- 12. Underground Seepage or Wetlands
- 13. Culvert Placement and Sizing
- 14. Borrow and Waste Areas
- 15. Utility Placement
- 16. Roadbed Stabilization
- 17. Floodplain/Floodway
- 18. Specifications Guide for Application of Temporary Seeding
- 19. Permanent Vegetation
- 20. Specifications Guide for Permanent Planting of Vegetation on Road and Right-of-Way

When planning for the considerations listed above, minimum acceptable standards must be adhered to. These standards have been established to control erosion and sedimentation during construction, and also to control erosion during the life-time operation of roads built in Watauga County.

APPENDIX C

EROSION AND SEDIMENTATION CONTROL PLAN CHECKLIST

The following items shall be incorporated with respect to specific site conditions, in an erosion and sedimentation control plan

LOCAT	ION INFORMATION	Design calculations cross sections and method of stabilization of
	Project location	existing and planned channels (include temporary linings)
-	Roads, street	Design calculations and construction details of energy
	North arrow	dissipators below culvert and storm sewer outlets (for rip-rap
-	Scale	aprons, include stone sizes (diameters and apron dimensions)
		Soil information below culvert storm outlets
	Adjoining lakes, streams or other	Design calculations and construction details to control ground-
	major drainage ways	water, i.e., seeps, high water table, etc.
CENER	AL SITE FEATURES	Names of receiving watercourse or name of municipal
		operator (only where stormwater discharges are to occur)
	North arrow	EDOCION CONTROL MEACURES
	Scale-	EROSION CONTROL MEASURES
	Property line	Legend
-	Legend	Location of temporary and permanent measures
	Existing contours	Construction drawings and details for temporary and
	Proposed contours	permanent measures
	Limit and acreage of disturbed area	Design calculations for sediment basin and other measures
-	Planned and existing building locations	Maintenance requirements during construction
	and elevations	Person responsible for maintenance during construction
	Planned and existing road locations	Maintenance requirements and responsible person(s) of
	and elevations	permanent measures
	Lot and/or building numbers	r
	Land use of surrounding areas	VECETATIVE CTABILITATION
-	Rock outcrops	<u>VEGETATIVE STABILIZATION</u>
-	Seeps or springs	Areas and acreage to be vegetatively stabilized
	Wetland limits	Planned vegetation with details of plants, seed, mulch and
	Easements	fertilizer
	Streams, lakes, ponds, drainage ways, dams	
	Boundaries of the total tract	Specifications for permanent and temporary vegetation Method of soil preparation
	If the same person conducts the land-disturbing	Wiethod of son preparation
-	activity and any related borrow or waste activity,	
	the related borrow or waste activity shall	
	constitute part of the land-disturbing activity unless	NOTE: Should include provision for ground cover on exposed slopes within
	the borrow or waste activity is regulated under the	15 working days following completion of any phase of grading,
	Mining Act of 1971, or is a landfill regulated by the	permanent ground cover for all disturbed areas within 30 working
	Division of Solid Waste Management. If the land-	days or 90 calendar days (which- ever is shorter) following
	disturbing activity and any related borrow or waste	completion of construction or development.
	activity are not conducted by the same person, they	
	shall be considered separate land-disturbing activities	
	Stockpiled topsoil or subsoil location	OTHER REQUIREMENTS
	Street profiles	
		Narrative describing construction sequence (as needed)
SITE D	RAINAGE FEATURES	Narrative describing the nature and purpose of the construction
	Existing and planned drainage patterns (include off-	activity
	site areas that drain through project)	Completed Financial Responsibility/Ownership Form (to be
	Size of Areas to be disturbed (Acreage)	signed by person financially responsible for project
	Size and location of culverts and sewers	Bid specifications regarding erosion control
	Soils information (type, special characteristics)	Construction sequence related to sedimentation and erosion
	Design calculations for peak discharges of runoff	control (include installation of critical measures prior to initiation
:	(including the construction phase and final runoff	of the land-disturbing activity and removal of measures after areas
	coefficients of the site)	they serve have been permanently stabilized)
	•	mey serve have been permanently stabilized)
	Design calculations and construction details for	
	culverts and storm sewers	

APPENDIX D FINANCIAL RESPONSIBILITY /OWNERSHIP FORM SEDIMENTATION POLLUTION CONTROL ACT

No person may initiate a land-disturbing activity on one or more acres as covered by the Act before this form and an acceptable erosion and sedimentation control plan have been completed and approved by the Land Quality Section, NC Department of Environment, and Natural Resources. (Please type or print and, if question is not applicable, place N/A in the blank).

	Project Name						
	Location of land-disturbing activity: County						
	City or Township	, ar	nd Highway/Stree	t			
	Approximate date land-disturbing activity will be commenced:						
	Purpose of development (residential, commercial, industrial, etc.):						
	Total acreage disturbed	or uncovered (including	off-site borrow a	nd waste areas):			
	Amount of fee enclosed	\$					
	Has an erosion and sedin	mentation control plan b	een filed? Yes	No			
	Enclosed	<u></u>					
	Person to contact should	sediment control issues	arise during land	l-disturbing activity	y.		
	Name	Telephon	e				
	Landowner(s) of Record	l (Use blank page to list	additional owners	s):			
	Name(s)						
			Cu	irrent Street Addre	SS		
<u>3.</u>	Person(s) or firm(s) who additional persons or firm	• •	Page No				
<u>3.</u>		ms):	Page No	disturbing activity			
<u>B.</u>	additional persons or fir	rm(s)	Page No ble for this land-o	disturbing activity	(Use a blank page		
В.	Name of Person(s) or Fi	rm(s)	Page No ble for this land-o	disturbing activity	(Use a blank page		

	e				
1 (-				
Mai	ling Address		Str	eet Address	
City	State	Zip	City	State	Zip
·			Talanhana	State	•
assumed nam	e, attach a copy of t	he certificate	artnership or other p of assumed name. I ne Registered Agent	If the Financially	
Name of Reg	istered Agent				
Mail	ling Address		Str	reet Address	
City	State	Zip	City	State	Zip
Telephone			Telephone _		
Telephone The above infounder oath. (Thin-fact or if not instruments for	ormation is true and his form must be sig t an individual by ar	correct to the ned by the fin n officer, dire	·	dge and belief and e person if an ind estered agent with	l was provided by nividual or his attornation
Telephone The above info under oath. (The infact or if not instruments for any change in the content of t	ormation is true and his form must be sig t an individual by ar the financially resp the information prov	correct to the ned by the fin n officer, dire	Telephone _ best of my knowled nancially responsible ctor, partner, or regi	dge and belief and e person if an ind istered agent with de corrected infor	l was provided by nividual or his attornation
Telephone The above info under oath. (The infact or if not instruments for any change in the content of t	ormation is true and his form must be sig t an individual by ar the financially resp the information prov	correct to the ned by the fin n officer, dire	Telephone _ best of my knowled nancially responsible ctor, partner, or regi on). I agree to provid	dge and belief and e person if an ind istered agent with de corrected infor	I was provided by n ividual or his attorn authority to execute mation should there
Telephone The above infounder oath. (The in-fact or if not instruments for any change in the signature Type or print national forms of the signature	ormation is true and his form must be sign an individual by are the financially respand the information proving	correct to the gned by the fir n officer, dire consible perso vided herein.	Telephone _ best of my knowled nancially responsible ctor, partner, or regi on). I agree to provide	dge and belief and e person if an ind istered agent with de corrected infor	I was provided by n ividual or his attorn authority to execute mation should there
Telephone The above infounder oath. (The in-fact or if not instruments for any change in the signature Signature State of North C	ormation is true and his form must be signal to an individual by any the financially respected information provides arolina, hereby certally before me this or and the information provides arolina, hereby certally before me this or and in the second second in the second secon	correct to the gned by the fin officer, dire consible persovided herein.	Telephone _ best of my knowled nancially responsible ctor, partner, or regi on). I agree to provid Title or Author	dge and belief and e person if an ind istered agent with de corrected informity	l was provided by n ividual or his attorn authority to execute mation should there

APPENDIX E

PRELIMINARY PLAT CHECKLIST

FOR SUBDIVISIO	N RECORD DATE SUBMITTED
NAME OF SUBDI	VISION
LOCATION	
OWNER	
LAND PLANNER	ADDRESS
SURVEYOR	ADDRESS
CHECKLIST	
1.	Surveyor shall submit CHECKLIST with signed certification stating that plat complies with Subdivision Regulations.
2.	Vicinity map embracing subdivision and surrounding area.
3.	SCALE: 1" = 100' or larger. In EXTREME cases may be 1" = 200'. One (1) reproducible 11"x 17" or smaller copy of plat.
4.	Name of subdivision and owner.
5.	North point, graphic scale, date.
6.	Boundaries of the tract shown with distances and approximate acreage.
7.	Names of adjoining property owners or subdivisions.
8.	The locations of existing sewers and water facilities and other utilities if any.
9.	The locations of existing streets, easements, bridges, culverts, watercourses, etc.
10.	Name, location and approximate dimensions of proposed streets, easements, parks and reservations, lot lines, etc.
11.	Proposed lot lines, building lines and approximate area.
12.	Lot numbers, if any.
13.	Types of proposed utilities shown or described.
14.	Proposed minimum building setbacks (typical section).
15.	Location of existing water areas/floodway if applicable as delineated by the county floodway boundary and flood insurance rate maps.
16.	Upon submission of Preliminary Plat, 3 copies of a sufficient soil erosion plan shall be submitted to the soil erosion coordinator.
17.	This plat conforms to general requirements and minimum design standards.

18.	Evidence of NCDOT driveway connection permit.
19.	Evidence of access right-of-way.
20.	Statement of average cross slope if applicable.
COMMENTS:	

APPENDIX F

FINAL PLAT CHECKLIST

FOR SUBDIV	ISION RECORD D.	ATE SUBMITTED
PRELIMINAR	Y APPROVAL DATE	
NAME OF SU	IBDIVISION	
LOCATION _		
OWNER	ADDRESS	TEL
ENGINEER _	ADDRESS	TEL
SURVEYOR _	ADDRESS	TEL
CHECKLIST		
1.	Submitted to the Planning Staff within 18 months prior to the scheduled meeting of the Planning B	
2.	Eight (8) copies of final plat. One reproducible (9 reproducible 11"x 17" or smaller copy of plat.	Sepia) and seven paper copies. One (1)
3.	A sketch vicinity map showing location in relation	n to the surrounding area.
4.	SCALE: 1" = 100' or larger.	
5.	Names, right-of-way, lines and easements of stre	eets and roads.
6.	Minimum building setback lines when applicable	
7.	Lot lines, numbers, and/or tract numbers.	
8.	Reservations, easements, public areas, of sites explanation of purpose.	for other than residential use with
9.	North point, graphic scale, date.	
10.	Location and description of monuments.	
11.	Names and location of adjoining subdivisions an adjoining unsubdivided property.	d streets and the location and ownership of
12.	Conforms to general requirements and minimum	design standards.
13.	Required improvements have been made or \$	bond posted.
14.	Required certificate for Recordation.	
15.	Location of existing water Areas/Floodway if Bou	indary and Flood Insurance Rate Maps.
16.	Types of proposed utilities shown or statement the approved for septic tank use by Appalachian Dis	

	17.	Density in units per acre.
	18.	Culvert/drainage facility location and size.
	19.	Variances granted, if any.
		D INSPECTION (DATE)
COMME	NTS:	

APPENDIX G

SUBDIVISION SPECIFICATIONS CHECKLIST

 _ 1.	Plat fee paid.
 _ 2.	Variance requested in writing.
 _ 3.	Bond to be submitted.
 _ 4.	Meets floodplain regulations.
 _ 5.	Acceptable average cross slope.
 _ 6.	Roads:
 _ a)	State
 _ b)	County. If County then:
	Meets criteria permitting county standardsMeets right-of-way requirementsMeets road bed requirementsSufficient drainage providedMeets grade requirementsMeets curve radius requirementsSufficient turnarounds providedMeets bridge requirements.
 _ c)	Access road meets right-of-way requirements.
 _ 7.	Lots: Meet frontage requirementsMeet area requirementsPanhandles usedMeet access requirementsPrivate drives used.
 _ 8.	Meets building setback requirements.
 _ 9.	Sufficient erosion control plan submitted.
 _ 10.	Property owners association rules established.
11	Compliance with other applicable local ordinances (zoning, etc.)

APPENDIX H

METHOD OF DEFINING SLOPE

The chief source of information for determination of slope is a contour map. The contour map supplies the necessary data for using the following formula to determine the average slope of a parcel:

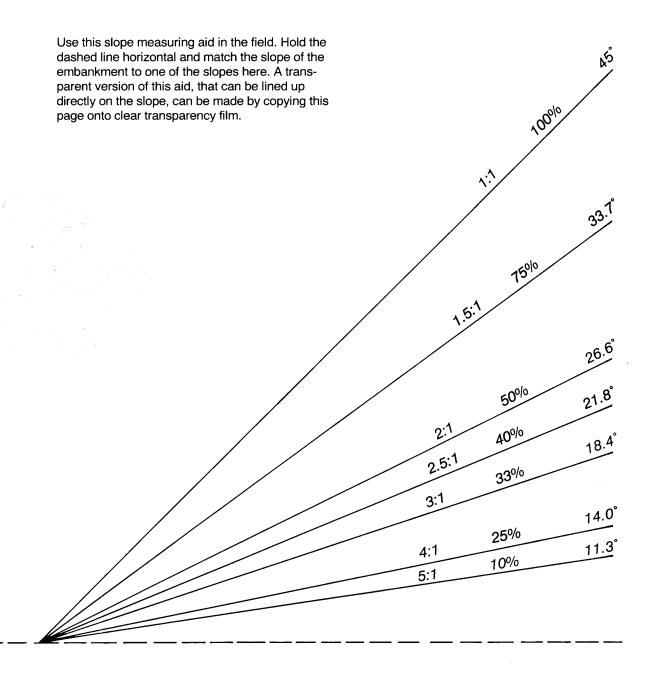
$$S = A$$

Where .0023 is a conversion factor, of square feet to acres, "I" is the contour interval (or the distance between adjacent contour lines on the map) in feet, "L" is the total length of the contour lines within the subject parcel, and "A" is the area in acres of the subject parcel.

- Step 1. Determine "I", the contour interval, by examining the interval, using the key on the map. For purposes of this example, an interval of five feet is used. (To achieve accuracy within one percent, the contour interval must be 10 feet or less).
- Step 2. Determine "L", the total length of the contour lines within the subject area, by tracing each line with a planimeter or similar device and converting to feet. In this example, "L" is 1,000 feet.
- Step 3. Determine "A", area (in acres) from the development plans or permit application. In this example, "A" is 5 acres.
- Step 4. Determine "S" by using the equation:

NOTE: Other methods of calculating average cross slope - using computer mapping/GIS technology - may be acceptable.

Slope Measurement



APPENDIX I

MINOR MAINTENANCE CHECKLIST

A. Bridge Approach

1. Check Signs on both ends of bridge.

Warning and Information Signs (straighten, clean, and cut weeds).

Bridge End Markers (clean and visible).

Check Guard Rails along approach (repair and straighten).

2. Clear Weed, Brush, and Overhanging Limbs.

Require clear visibility of bridge.

Police and clean area around bridge.

Remove all debris from site.

B. Side Ditches and Stream Channel

- 1. Clear side ditches of all brush, weeds and debris.
- 2. Clear debris and obstructions from stream channel through full width of R.O.W.
- 3. Eliminate all brush growing under the bridge.

C. Erosion of Bridge Approach

- 1. At gutter line on shoulder fill any eroded areas.
- 2. At gutter line, build (if needed) paved channel to carry water to side ditch at non-erosive velocity.
- 3. Check shoulders for erosion signs fill and tamp erosion channels.

D. Condition of Approach Road Traffic Lanes

- 1. Fill all ruts.
- 2. Check transition from road to bridge must be smooth.
- 3. Build short bituminous ramp to provide transition in difficult cases.

E. Bridge Structure

1. Cleaning Deck

Clean all dirt, gravel, trash and debris from deck. Clear all gutters and all drainage outlets. Remove any obstructions causing ponding of water. Direct deck drains away from all structural components.

2. Deck Maintenance (Wood Decks)

Check transverse planking for breaks, rotting, or any weakness. Replace individual planks if needed. Check longitudinal "tread" planks for damage, excessive wear, breaks, shattering, looseness or rot. Replace damaged planks - re-nail old planks if required. Pull any protruding nails and replace.

3. Deck Maintenance (Concrete Decks)

Clean, check depth, and flush all open cracks. Dry such cracks and fill totally with liquid asphalt or other such sealing compound. Make notes on any system of patterned crack and report them to road supervisor. For small shrinkage cracks (those not fully opened) check with road supervisor about a spray coat sealant. Pop-outs, surface deterioration, or chuck holes in deck must be cleaned thoroughly and packed smooth with bituminous road surface mixture. Provide a mechanical "lock" to hold patch in place. Eliminate "low" spots to prevent water ponding.

F. Expansion Joints

Deck expansion joints should be identified and cleaned. Remove dirt, gravel, debris and other obstructions from expansion joint opening. Do this when bridge is cool so joint is as wide open as possible. For open expansion joint slot, fill the opening with an elastic joint sealer compound or a special compressible composite joint filler. For plate covered joint slot, clean the sliding surface of any obstructions and treat sliding surface if necessary to make it free operating.

G. Bridge Structural Components

1. Truss Bridges

Clear debris from truss joints, flanges of truss members, or any pockets that have collected debris, gravel or dirt.

2. Girders and Beams

Clear any debris found on flanges or on any bracing occurring on the structure.

Handrails and Curbs

Repair any bent, broken, or missing parts of the bridge handrail or curbs.

4. Bearing Devices

Bearing devices are points where bridge structure is attached to the substructure (piers, abutments, or other supports). Identify the "fixed" and movable bearings. Clear all dirt, disintegrated concrete, debris of any kind which collects around the bearings - fixed or movable. Especially clear any obstruction that would prevent movable support from being able to function. Once cleared, spray with oil to prevent rusting and to assist movement.

H. Substructure

1. Abutments

Note cracking of main wall or wing wall. Assess serious movement of any part of the abutment. Report out-of-plumb components and any serious deterioration of the abutment. Note any erosion of stream that may undermine the abutment, and eliminate cause. Fill and tamp any rodent holes along base of the abutment and its wing walls.

Piers

Note and correct any water drainage on pier or the pier cap. Note any cracks or deterioration of pier. Repair where possible. Check for undermining of pier foundation and correct cause if possible. Check pier for "plumb-ness" or any signs of movement.

Source: Minor Maintenance Manual For County Bridges, Highway Extension and Research Project for Indiana Counties and Cities, Purdue University, 1984.

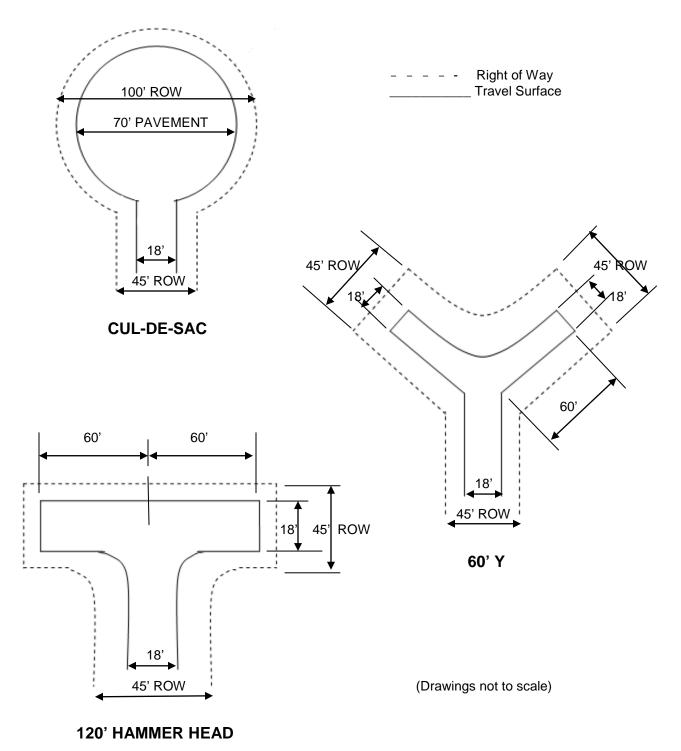
APPENDIX J

BUFFERING AND SCREENING

- (A) Where a commercial or multi-family use PUD is proposed adjacent to a single family residential use, side and rear yard setback of 30 feet shall be observed for buildings, parking, or storage. This area is to be used as a buffer and shall be landscaped as follows. Buffers shall consist of plantings of evergreen and/or deciduous trees spaced no more than thirty (30) feet apart. Such trees shall be at least six to seven (6-7) feet tall for evergreens and six to eight (6-8) feet tall with a one and one half (1-1/2) inch caliper (trunk diameter 6 inches above grade) for deciduous trees at time of planting and shall reach a height of no less than twenty (20) at maturity. Where utility easements conflict with this height requirement, the requirement may be lessened at the discretion of the Watershed Administrator. Planning Staff. In addition, plantings of low growing shrubs, and/or trees shall be placed at ten (10) foot intervals. Plantings within buffer zones shall be staggered unless topography is prohibitive. No planting shall be placed in the road right-of-way. Lists of recommended plantings are available from the Planning and Inspections Department.
- (B) Where a commercial or multi-family use PUD is proposed adjacent to a commercial or multi-family use side and rear yard setback of 15 feet shall be observed for buildings, parking, or storage. This area is to be used as a buffer and shall be landscaped as follows. Buffers shall consist of plantings of evergreen and/or deciduous trees spaced no more than thirty (30) feet apart. Such trees shall be at least six to seven (6-7) feet tall for evergreens and six to eight (6-8) feet tall with a one and none half (1-1/2) inch caliper for deciduous trees at time of planting and shall reach a height of no less than twenty (20) feet at maturity, except as described in section 602(A). In addition, permanent ground cover such as grasses shall be established.
- (C) Walls, fences, earthen berms, or other natural features may be used in combination with or in lieu of planted buffers if approved as part of a permit. Considerations include but are not limited to:
 - (1) Any existing significant vegetation within the buffer(s) may be preserved and credited towards meeting the standard for the required buffer. Existing fences, berms and or walls within the buffer(s) may be used to fulfill the standards set forth for the buffer providing these elements are healthy and in a condition of good repair. Chain link fencing is not acceptable in meeting the performance criteria of this ordinance.
 - (2) Installation of supplemental vegetation and/or site features may be required at the time of site plan review, if existing vegetation and/or site features within the buffer do not meet or exceed the requirements of this ordinance.
- (D) Open storage areas, exposed machinery and outdoor areas used for the storage and collection of rubbish must be visually screened from roads and surrounding land uses. Suitable types of screening include opaque wood fences and dense evergreen hedges of six (6) feet or more in height.

NOTE: These are excerpts from Watershed Zoning Ordinance, use that which is applicable.

APPENDIX K FIRE APPARATUS ACCESS ROADS



APPENDIX L

POLICY STATEMENT AFFORDABLE WORKFORCE HOUSING

Background

The generally accepted definition of affordability is for a household to pay no more than 30 percent of its annual income on housing. An estimated 12 million renter and homeowner households now pay more than 50 percent of their annual income on housing. The lack of affordable housing is a significant hardship for low-income and working households and prevents them from meeting other basic needs, such as food, clothing, transportation and medical care.

Availability of housing for all income levels is critical for balanced and healthy growth of the County. Employers seeking to locate in Watauga County need to first attract and then maintain a workforce. A key component to workforce recruitment and retention is affordable and centrally located housing. Job satisfaction becomes more of a challenge when workers can only find affordable housing by living far from their jobs and enduring long commutes.

Policy

The county will seek to work with the developers and nonprofit housing organizations to provide for affordable units in developments and ensure that such units are compatible with other homes in the development. Affordable units should include both units for sale and units for rent. Developers should promote a design criterion that disperses affordable homes throughout a development and encourages a variety of housing types.

Streamlined Permitting Process

Improved coordination of the permitting process at the state and local levels could result in lower housing costs. The permitting process often involves dealing with city, county and state approval boards, all of which require a variety of permits and approvals (i.e. – fire protection, sewer hookup, plumbing, environmental, road construction, electrical, building, etc.). Often the various levels of governmental authorities do not have effective communication and co-approval systems, which cause can unnecessary delays, increase construction costs and ultimately hinder affordable housing.

Density

Real estate of all types flourishes best in livable communities that offer a high quality of life at a reasonable cost. Livable communities offer a variety of affordable housing choices, good schools, quality public services, open space, and a strong employment base. One of the most challenging aspects to promoting these essential livable community elements is density. Building at higher densities in the appropriate locations is vital to provide greater choice and affordability in housing.

Employer-Assisted Housing

Employer-assisted housing (EAH) refers to benefits that enable employees to purchase homes or secure affordable rental housing, often within designated neighborhoods located near the workplace. Benefits can take a number of forms, including grants or forgivable loans for down payments and closing costs, reduced-cost financing, and matched savings plans. Providing an EAH benefit can help employers reduce turnover, leading to lower training and hiring costs. In addition, EAH can increase loyalty and morale, support bottom-line business goals, and strengthen links with the local community.

APPENDIX M

DEVELOPER AUTHORIZATION FORM

For projects being developed by person(s) other than land owner(s)

Name of Project:		
Land Owner(s)		
Developer(s)		
	oper(s) is/are authorized to sub n behalf of the above-named La	t to Watauga County fo
Land Owner(s) Signature	;	Date

Blank Page

AGENDA ITEM 5:

PUBLIC HEARING TO ALLOW CITIZEN COMMENT ON THE FY 2018 PROPOSED BUDGET

MANAGER'S COMMENTS:

A public hearing has been scheduled to allow citizen comment on the Manager's Recommended Budget for Fiscal Year 2018. Included in your packet are changes that were made during your budget work sessions. At the conclusion of the public hearing, you may wish to schedule an additional work session to make any additional changes prior to staff preparing the budget ordinance for adoption at one of the Board's June meetings.

Direction from the Board is requested.

PUBLIC HEARING NOTICE

THE WATAUGA COUNTY MANAGER'S RECOMMENDED BUDGET FOR FISCAL YEAR 2017/2018 HAS BEEN SUBMITTED TO THE WATAUGA COUNTY BOARD OF COMMISSIONERS AS OF TUESDAY, MAY 2, 2017. A COPY OF THE PROPOSED **BUDGET** IS **AVAILABLE** FOR **PUBLIC INSPECTION ONLINE** AT WWW.WATAUGACOUNTY.ORG; IN THE COUNTY MANAGER'S OFFICE LOCATED IN THE WATAUGA COUNTY ADMINISTRATION BUILDING; AND AT THE PUBLIC LIBRARIES IN BOONE, BLOWING ROCK AND THE WESTERN WATAUGA COMMUNITY CENTER. A PUBLIC HEARING ON THE PROPOSED BUDGET SHALL BE HELD ON TUESDAY, MAY 16, 2017, AT 5:30 P.M. TO ALLOW PUBLIC COMMENT AT WHICH TIME ANY PERSONS WHO WISH TO BE HEARD ON THE BUDGET MAY APPEAR. THE BUDGET HEARING WILL BE HELD IN THE COMMISSIONERS' BOARD ROOM LOCATED IN THE WATAUGA COUNTY ADMINISTRATION BUILDING AT 814 WEST KING STREET, BOONE, NORTH CAROLINA. IF YOU HAVE QUESTIONS, PLEASE CALL 265-8000.

> JOHN WELCH CHAIRMAN

			Budget Change Summary
	Gener	al Fund	
	Revenues	Expenditures	
5/4/2017		(1,225)	remove 3% from BCC cola
		777	Children's Playhouse from \$1,223 to \$2,000
		500	Children's Council from \$1,500 to \$2,000
		(52)	General Admin, Misc Expense reduced from \$39,777 to \$39,725
	3,523,475		Ad Valorem Taxes Revenues increased by 4 cent from .313 to .353 cent per \$100 of value
		1,500,000	Transfer to CIP increased for School Long Term CIP
		2,023,475	Transfer to CIP increased for County Community Recreation Facilities
5/8/2017		8,000	Community Care Clinic from \$17,000 to \$25,000
		500	Children's Playhouse from \$2,000 to \$2,500
		500	Children's Council from \$2,000 to \$2,500
		(3,000)	Retiree Health Insurance from \$200,000 to \$197,000
		(2,000)	Unemployment Contributions from \$15,000 to \$13000
		(2,000)	General Liability and Property Insurance from \$200,000 to \$198,000
		(2,000)	General Admin, Misc Expense reduced from \$39,725 to \$37,725
net change	\$ 3,523,475	\$ 3,523,475	Overall Budget Increase
	CIP	Fund	
5/4/2017	3,523,475		Transfer from General Fund
		1,500,000	School Long Term CIP
		2,023,475	County Community Recreation Facilities
net change	\$ 3,523,475	\$ 3,523,475	Overall Budget Increase

Blank Page

AGENDA ITEM 6:

PROPOSED PROCLAMATION FOR ELDER ABUSE AWARENESS DAY

MANAGER'S COMMENTS:

Ms. Betsy Richards, Ms. Stevie John and Ms. Angie Boitnotte will present a proclamation declaring June 15, 2017, as "World Elder Abuse Awareness Day" in North Carolina.

Board action is requested to adopt the proclamation as presented.



MEMORANDUM

TO: Deron Geouque, County Manager

FROM: Betsy Richards, Watauga DSS, Adult Services Supervisor

Stevie John, High Country Area Agency on Aging, Ombudsman

Angie Boitnotte, Watauga Project on Aging, Director

DATE: May 9, 2017

SUBJECT: Request for Board of Commissioners' Recognition of Vulnerable Adult and Elder Abuse Awareness Month and World Elder Abuse Awareness

Day

Attached, please find Governor Roy Cooper's Proclamation for Vulnerable Adult and Elder Abuse Awareness Month 2017 and World Elder Abuse Awareness Day on June 15, 2017. Governor Cooper has proclaimed May 14, 2017 through June 18, 2017 as Vulnerable and Elder Abuse Awareness Month in North Carolina. This timeframe ties the awareness period to both the Mother's Day and Father's Day holidays, in the hopes of reinforcing the spirit of respecting and valuing, not just parents, but all elders.

In state fiscal year 2016, there were 25,980 reports of abuse, neglect or exploitation of vulnerable and older adults made to North Carolina's 100 County Departments of Social Services. Unfortunately, national and international research shows that abuse, neglect and exploitation of vulnerable and older adults are grossly under reported. Reports are made not only by doctors and

other professionals, but by family members and concerned citizens in our communities. North Carolina's vulnerable and older adults of all social, economic, racial and ethnic backgrounds may be targets of abuse, neglect or exploitation which can occur in families, long-term care facilities and communities. Protecting North Carolina's vulnerable and older adults is a community responsibility and all citizens are charged under state law to report suspected abuse, neglect or exploitation to their local County Department of Social Services.

The Division of Aging and Adult Services partners with County Departments of Social Services and other agencies at the county and state level to offer statewide programs for adult protective services and to increase awareness about elder abuse and consumer fraud. Locally, Watauga County has an Elderly and Disabled Adult Abuse Prevention Team that meets monthly and is a voluntary collaboration of several community-based agencies and organizations whose primary goal is to protect and promote the health and welfare of elderly and disabled adults within Watauga County.

We all have the responsibility to support the safety, welfare, and dignity of North Carolina's vulnerable and older adults. We urge all citizens to work together to help protect adults from abuse, neglect, and exploitation. It is imperative that North Carolinians refuse to tolerate the indignity of Elder Abuse. Therefore, please see the attached proposed proclamation for Watauga County.

Thank you for your consideration.

Enclosures

STATE OF NORTH CAROLINA



COUNTY OF WATAUGA

WORLD ELDER ABUSE AWARENESS DAY JUNE 15, 2017 A PROCLAMATION

WHEREAS, Watauga County's seniors deserve to live safely with dignity, and as independently as possible, with the supports they need; and

WHEREAS, Elder abuse is most often defined as any act that harms a senior or jeopardizes his or her health or welfare. Victims of this crime come from all walks of life and does not discriminate among social, racial, ethnic, or religious backgrounds; and

WHEREAS, Eliminating abuse to older persons is each community's responsibility; the County of Watauga is concerned about the risk to our older residents who suffer from neglect or are victims of financial, emotional or physical abuse; and

WHEREAS, All of our residents should watch for signs of abuse such as physical trauma, withdrawal, depression, anxiety, fear of family members, friends or caregivers; and

WHEREAS, Watauga County joins North Carolina, this nation, and the world in recognizing World Elder Abuse Awareness Day.

NOW, THEREFORE, BE IT PROCLAIMED that the Watauga Board of Commissioners and the people of our great county, do hereby proclaim June 15, 2017 as Elder Abuse Awareness Day and encourage everyone to commit to build safer communities for our vulnerable adult and elderly residents.

ADOPTED this the $\underline{16}^{th}$ day of \underline{May} , $\underline{2017}$.



John Welch, Chairman
Watauga County Board of Commissioners

ATTEST:

Anita J. Fogle, Clerk to the Board



State of North Carolina

ROY COOPER

GOVERNOR

VULNERABLE ADULT AND ELDER ABUSE AWARENESS MONTHS

2017

BY THE GOVERNOR OF THE STATE OF NORTH CAROLINA

A PROCLAMATION

WHEREAS, North Carolina joins the world in recognizing World Elder Abuse Awareness Day every June 15th; and

WHEREAS, protecting North Carolina's vulnerable and older adults is a community responsibility, and all citizens are charged under state law to report suspected abuse, neglect, or exploitation to their local County Department of Social Services; and

WHEREAS, North Carolina's vulnerable and older adults of all social, economic, racial, and ethnic backgrounds may be targets of abuse, neglect, or exploitation which can occur in families, long-term care settings, and communities; and

WHEREAS, in state Fiscal Year 2016 there were 25, 980 reports of abuse, neglect, or exploitation of vulnerable and older adults made to North Carolina's 100 County Departments of Social Services; and

WHEREAS, national and international research shows that abuse, neglect, and exploitation of vulnerable and older adults is grossly underreported; and

WHEREAS, the State of North Carolina enacted the nation's first elder abuse law, and recognizes the need for a comprehensive system of protection for vulnerable and older adults; and

WHEREAS, Mother's and Father's Days are national holidays intended to honor, respect, and promote the dignity and well-being of our older citizens;

NOW, THEREFORE, I, ROY COOPER, Governor of the State of North Carolina, do hereby proclaim Mother's Day through Father's Day, May 14 – June 18, 2017, as "**VULNERABLE ADULT AND ELDER ABUSE AWARENESS MONTHS**" in North Carolina, and commend observance to all citizens.



Roy Cooper

Governor

Blank Page

AGENDA ITEM 7:

TAX MATTERS

A. Monthly Collections Report

MANAGER'S COMMENTS:

Mr. Larry Warren, Tax Administrator, will present the Monthly Collections Report and be available for questions and discussion.

The reports are for information only; therefore, no action is required.

Monthly Collections Report

Watauga County

Bank deposits of the following amounts have been made and credited to the account of Watauga County. The reported

totals do not include small shortages and overages reported to the Watauga County Finance Officer

Monthly Report April 2017

	Current Month Collections	Current Month Percentage	Current FY Collections	Current FY Percentage	Previous FY Percentage
General County					
Taxes 2016	260,485.26	32.81%	26,409,339.69	98.10%	97.95%
Prior Year Taxes	39,236.63		499,476.47		
Solid Waste User Fees	38,400.90	28.41%	2,462,714.31	96.85%	96.57%
Green Box Fees	977.66	NA	7,871.08	NA	NA
Total County Funds	\$339,100.45		\$29,379,401.55		
Fire Districts					
Foscoe Fire	4,197.54	31.51%	452,701.04	98.39%	98.37%
Boone Fire	9,989.18	35.48%	868,775.39	98.15%	97.58%
Fall Creek Service Dist.	310.68	56.49%	9,385.85	97.55%	96.10%
Beaver Dam Fire	2,030.30	35.54%	101,925.91	97.00%	96.86%
Stewart Simmons Fire	584.77	19.11%	125,436.50	98.34%	97.76%
Zionville Fire	2,003.58	28.03%	109,213.15	96.43%	96.56%
Cove Creek Fire	3,910.34	30.35%	232,369.17	97.11%	97.09%
Shawneehaw Fire	1,303.75	44.02%	94,581.30	98.74%	97.88%
Meat Camp Fire	3,874.88	26.86%	195,712.85	95.40%	95.62%
Deep Gap Fire	2,708.38	27.86%	181,294.84	97.19%	97.50%
Todd Fire	689.73	35.43%	60,710.34	98.02%	97.55%
Blowing Rock Fire	4,356.03	30.00%	462,031.59	98.27%	97.95%
M.C. Creston Fire	154.28	21.09%	6,342.72	91.20%	85.13%
Foscoe Service District	605.66	43.50%	69,796.12	98.98%	97.81%
Beech Mtn. Service Dist.	12.48	30.62%	1,443.70	98.15%	99.85%
Cove Creek Service Dist.	0.00	0.00%	324.15	100.00%	100.00%
Shawneehaw Service Dist	100.67	12.41%	5,892.77	90.33%	92.37%
	\$36,521.57		\$2,968,551.54		
<u>Towns</u>					
Boone	42,969.67	39.99%	5,670,660.67	98.97%	98.77%
Municipal Services	2,800.98	47.34%	129,009.63	97.72%	97.03%
Boone MV Fee	0.00	NA	2,092.77	NA	NA
Blowing Rock	0.00	NA	2,465.40	NA	NA
Seven Devils	0.00	NA	1,532.21	NA	NA
Beech Mountain	0.00	NA	5,036.65	NA	' NA
Total Town Taxes	\$45,770.65		\$5,810,797.33		
Total Amount Collected	\$421,392.67	•	\$38,158,750.42		

_Tax Collections Director

Tax Administrator

AGENDA ITEM 7:

TAX MATTERS

B. Refunds and Releases

MANAGER'S COMMENTS:

Mr. Warren will present the Refunds and Releases Reports. Board action is required to accept the Refunds and Releases Reports.



| WATAUGA COUNTY | RELEASES - 04/01/2017 TO 04/28/2017

P 1 tncrarpt

		CAT YEAR PROPERTY	BILL	EFF DATE		VALUE		
OWNER	NAME AND ADDRESS	REASON			REF NO		CHARGE	AMOUNT
1002708	ALDRIDGE, VIRGINIA	PP 2016 2708999	1134 (04/28/2017 F01		0	G01 F01	.94 .15
	589 HOWARDS CREEK RD	TAX RELEASES VEHICLE TRAN			6080		G01L F01L	.09
	BOONE, NC 28607	,						1.20
1531436	COFFEY, SAMUEL SCOTT	PP 2014 531436999	2313	04/28/2017 F02		0	SWF G01	80.00 10.39
	1304 SPEAR BRANCH RD	TAX RELEASES		RS AGO AND T	6085 HE		F02	1.66
	MOUNTAIN CITY, TN 37683	REAL ESTATE	WAS FO	RECLOSED ON				92.05
1531436	COFFEY, SAMUEL SCOTT	PP 2015 531436999	2290	04/28/2017 F02		0	SWF G01	80.00 10.39
	1304 SPEAR BRANCH RD	TAX RELEASES		RS AGO AND T	6086 THE		F02 G01L	1.66 1.04
	MOUNTAIN CITY, TN 37683	REAL ESTATE					F02L	.17
								93.26
1531436	COFFEY, SAMUEL SCOTT	PP 2016 531436999	2452 (04/28/2017 F02		0	SWF G01	80.00 10.39
	1304 SPEAR BRANCH RD	TAX RELEASES MH BURNED DO		RS AGO AND I	6087 HE		F02 G01L	1.99 1.04
	MOUNTAIN CITY, TN 37683	REAL ESTATE	WAS FOR	RECLOSED ON			F02L	.20
								93.62
1539253	CRIPPEN HOSPITALITY INC	PP 2016 539253999	2526 (04/28/2017 C03		0	G01	236.57
	P O BOX 528	TAX RELEASES CLOSED IN 20			6082			
	BLOWING ROCK, NC 286050528							
1380195	DON BUTLER & ASSOC INC	PP 2016 380195999	1910 (04/28/2017 C02		0	G01 C02	1.94 2.54
	P O BOX 1801	TAX RELEASES NO LONGER IN		ESS. IN NURS	6088			4.48
	BOONE, NC 28607	SINCE SEPTEM						
1612438	EVANS BUSINESS SERVICES, INC	PP 2016 612438999	3378	04/28/2017 F02		0	G01 F02	3.88 .74
	320 SELMA CIRCLE	612438999 TAX RELEASES out of busin	s ness 201	- 0 -	6079		-	4.62
	BOONE, NC 28607	cac of Eabin	2000 20.					1.02



| WATAUGA COUNTY | RELEASES - 04/01/2017 TO 04/28/2017

P 2 tncrarpt

	CAT YEAR BILL EFF DATE PROPERTY JUR	VALUE		
OWNER NAME AND ADDRESS	REASON	REF NO	CHARGE AMOUN	NT ——
1581350 GOLD AND CLOSEOUT CONNECTION 499 E KING ST	PP 2015 2814 04/28/2017 581350999 C02 TAX RELEASES OUT OF BUSINESS	0		
BOONE, NC 28607	OOT OF BOBINEDS		17.2	
1581350 GOLD AND CLOSEOUT CONNECTION 499 E KING ST	PP 2016 2950 04/28/2017 581350999 C02 TAX RELEASES OUT OF BUSINESS 2014		G01 4.8 6.3 11.2	85 36
BOONE, NC 28607	OUI OF BUSINESS 2014		11.2	Z
1595614 GRIFFIN, STEVEN DOUGLAS 371 COOLWOODS DRIVE BOONE, NC 28607	PP 2016 583 04/28/2017 1119 F02 TAX RELEASES SOLD BOATS IN 2016		F02 28.2 G01 146.6 F02L 2.8 G01L 14.6	64 81 66
			192.2	
MAINS, TAMMY IRENE 347 CALEBWAY ROAD	PP 2016 2481 04/28/2017 534602999 F10 TAX RELEASES SOLD BOAT PRIOR TO 2016		G01L .1	57 25 16 03
BOONE, NC 28607			2.0	01
1617414 SCHRICKER, BILL PO BOX 372697 SATELLITE BCH, FL 32937	PP 2016 3500 04/28/2017 617414999 F10 TAX RELEASES TRAVEL TRAILER MOVED FROM WATE	6081	SWF 80.0 G01 80.4 F10 12.8	44 85
1570927 STATE OF NORTH CAROLINA .C/O STATE PROPERTY OFFICE 1321 MAIL SERVICE CENTER RALEIGH, NC 27699	RE 2016 2193 04/28/2017 1879-00-0108-000 F08 TAX RELEASES OWNED BY STATE OF NORTH CAROL: DEEDED 10/21/13 PROPERTY EXEM	6090 INA	F08 49.9 G01 312.3 SWF 80.0	37 00
1570927 STATE OF NORTH CAROLINA .C/O STATE PROPERTY OFFICE 1321 MAIL SERVICE CENTER RALEIGH, NC 27699	RE 2016 2194 04/28/2017 1879-00-2773-000 F08 TAX RELEASES OWNED BY STATE OF NORTH CAROL: DEEDED 10/21/13 PROPERTY EXEM	6089 INA	F08 G01 210.6 SWF 80.0	65 00 ——



| WATAUGA COUNTY | RELEASES - 04/01/2017 TO 04/28/2017

P 3

		CAT YEAR PROPERTY	BILL	EFF	DATE JUR		VALUE		
OWNER NAME AND ADDRESS		REASON				REF NO		CHARGE	AMOUNT
1702023 SULLIVAN, NEIL C		PP 2016 288	117	04/28	/2017 C05		0	G01 G01L	18.94 1.89
8213 GREENFORD CT		TAX RELEASES SOLD IN 2015			003	6092		GUIL	20.83
CHARLOTTE, NC 28277		SOLD IN 2015							20.63
1750911 TIM GENTRY REALTOR			702	04/28	/2017 C03		0	G01	6.92
PO BOX 105		1313 TAX RELEASES			C03	6083			
BLOWING ROCK, NC 28605		OUT OF BUSIN	ESS						
1561785 TRIVETT, WILLIAM G (AP	TS)	PP 2016	2784	04/28	/2017		0	G01	1.19
272 TRIVETT CIRCLE		561785999 TAX RELEASES			F04	6084		F04	.19
SUGAR GROVE, NC 28679		APTS BURNED	DOWN 1	N 201	.5				1.38
1753384 WINEBARGER, LLOYD KEVI	N			04/28	/2017		0	F09	60.70
112 MOONLIGHT DR		2914-30-0771 TAX RELEASES			F09	6075		G01 SWF	379.98 160.00
TODD, NC 28684		SPLIT IN 201	6 NOW	TWO P	ARCELS				600.68
1601512 WOOD, KENNETH BUDDY		PP 2016	3222	04/28	/2017		0	G01	6.54
633 E KING ST		601512999 TAX RELEASES			C02	6078		C02	8.57
BOONE, NC 28607		GAVE BOAT AWA	AY NO	LONGE	R IN WA	TAUGA CO			15.11
DETAIL SUMMARY	COUNT: 19	REL	EASES	- TOT	'AL		0		2,333.28

| WATAUGA COUNTY | RELEASES - 04/01/2017 TO 04/28/2017

P 4

RELEASES - CHARGE SUMMARY FOR ALL CLERKS

YEAR	CAT	CHARGE			TRUOMA	
2014 2014 2014	PP	F02 G01 SWF	BOONE FIRE PP WATAUGA COUNTY PP SOLID WASTE USER FEE		1.66 10.39 80.00	
			2014	TOTAL	92.05	
2015 2015 2015 2015 2015 2015 2015	PP PP PP PP	C02 C02L F02 F02L G01 G01L SWF	BOONE PP BOONE LATE LIST BOONE FIRE PP BOONE FIRE LATE LIST WATAUGA COUNTY PP WATAUGA COUNTY LATE LIST SANITATION USER FEE		8.90 .89 1.66 .17 17.18 1.72 80.00	
			2015	10111	110.52	
2016 2016 2016 2016 2016 2016 2016 2016	RE RE PP PP PP PP PP PP PP	F08 F09 G01 SWF C02 F01 F01L F02 F02L F04 F10 F10L G01 G01L SWF	SHAWNEEHAW FIRE RE MEAT CAMP FIRE RE WATAUGA COUNTY RE SANITATION USER FEE BOONE PP FOSCOE FIRE PP FOSCOE FIRE LATE LIST BOONE FIRE PP BOONE FIRE LATE LIST BEAVER DAM FIRE PP DEEP GAP FIRE PP DEEP GAP FIRE LATE LIST WATAUGA COUNTY PP WATAUGA COUNTY LATE LIST SANITATION USER FEE		83.55 60.70 903.00 320.00 17.47 .15 .02 30.84 3.01 .19 13.10 .03 520.81 17.84 160.00	
				TOTAL	2,130.71	
			SUMMARY	TOTAL	2,333.28	



| WATAUGA COUNTY | RELEASES - 04/01/2017 TO 04/28/2017

P 5

RELEASES - JURISDICTION SUMMARY FOR ALL CLERKS

JUR	YEAR	CHARGE			AMOUNT	
C02 C02 C02 C02 C02 C02	2015 2015 2015 2015 2016 2016	C02 C02L G01 G01L C02 G01	BOONE PP BOONE LATE LIST WATAUGA COUNTY PP WATAUGA COUNTY LATE LIS BOONE PP WATAUGA COUNTY PP	Т	8.90 .89 6.79 .68 17.47	
			C02	TOTAL	48.06	
C03	2016	G01	WATAUGA COUNTY PP		243.49	
			C03	TOTAL	243.49	
C05 C05	2016 2016	G01 G01L	WATAUGA COUNTY PP WATAUGA COUNTY LATE LIS	T	18.94 1.89	
				TOTAL		
F01 F01 F01 F01	2016 2016 2016 2016	F01 F01L G01 G01L	FOSCOE FIRE PP FOSCOE FIRE LATE LIST WATAUGA COUNTY PP WATAUGA COUNTY LATE LIS	т	.15 .02 .94 .09	
F02 F02 F02 F02 F02 F02 F02 F02 F02 F02	2014 2014 2015 2015 2015 2015 2016 2016 2016 2016 2016	F02 G01 SWF F02 F02L G01L SWF F02 F02L G01 G01L SWF	BOONE FIRE PP WATAUGA COUNTY PP SOLID WASTE USER FEE BOONE FIRE PP BOONE FIRE LATE LIST WATAUGA COUNTY PP WATAUGA COUNTY LATE LIS SANITATION USER FEE BOONE FIRE PP BOONE FIRE LATE LIST WATAUGA COUNTY PP WATAUGA COUNTY PP WATAUGA COUNTY LATE LIS SANITATION USER FEE	т	1.66 10.39 80.00 1.66 .17 10.39 1.04 80.00 30.84 3.01 160.91 15.70 80.00	
			F U 2	IOIAL	475.77	
F04 F04	2016 2016	F04 G01	BEAVER DAM FIRE PP WATAUGA COUNTY PP		.19 1.19	
				TOTAL	1.38	
F08 F08 F08	2016 2016 2016	F08 G01 SWF	SHAWNEEHAW FIRE RE WATAUGA COUNTY RE SANITATION USER FEE		83.55 523.02 160.00	
				TOTAL		
F09 F09 F09	2016 2016 2016	F09 G01 SWF	MEAT CAMP FIRE RE WATAUGA COUNTY RE SANITATION USER FEE		60.70 379.98 160.00	



| WATAUGA COUNTY | RELEASES - 04/01/2017 TO 04/28/2017

P 6

RELEASES - JURISDICTION SUMMARY FOR ALL CLERKS

JUR	YEAR	R CHARGE		AMOUNT
		F09	TOTAL	600.68
F10 F10 F10 F10 F10	2016 2016 2016	5 F10 DEEP GAP FIRE PP 5 F10L DEEP GAP FIRE LATE LIST 5 G01 WATAUGA COUNTY PP 5 G01L WATAUGA COUNTY LATE LIST 5 SWF SANITATION USER FEE		13.10 .03 82.01 .16 80.00
		F10	TOTAL	175.30
		SUMMARY	TOTAL 2	,333.28

Blank Page

AGENDA ITEM 7:

TAX MATTERS

C. Property Tax Appeal

MANAGER'S COMMENTS:

The Appalachian Theater in Boone has applied for tax exemption on their property. The reason for the untimely application was the organization thought the exemption was automatic due to their non-profit status. Staff understands that the application would be granted going forward so long as the application was submitted in a timely manner. The current amount owed is \$8,152.73.

The appeal would have been filed with the Board of Equalization and Review but since this Board has adjourned the appeal is required to be heard by the Board of Commissioners.

Board action is required to accept or deny Appalachian Theater's application for tax exemption on the requested property.



WATAUGA COUNTY TAX ADMINISTRATION

Courthouse, Suite 21 – 842 West King Street – Boone, NC 28607 (828) 265-8021 – FAX (828) 264-3230

MEMORANDUM

TO: Deron T. Geouque

FROM: Larry D. Warren

SUBJECT: Application for Tax Exemption

DATE: May 02, 2017

I am in receipt of an application for property tax exemption by The Appalachian Theatre of the High Country, Inc. which was submitted outside of our regular listing period. They were under the assumption that because they are a 501(c)(3) that an exemption status was automatic. They were told that an application would have to be made because operating as a non-profit does not automatically qualify an entity for tax exemption.

General Statute 105-282.1(a1) allows for late application upon showing good cause by the Applicant for having not filed during the regular listing period.

I would like to present the application for exemption at the May 16th Commissioners' meeting for the Board's consideration.

Thank you.

APPLICATION for TAX YEAR 201

Property Tax Exemption or Exclusion

COUNTY: WATAUCA		MUNICIPALITY: BOONE
Full Name of Owner(s): THE APPACALIAN T	THEATRE OF THE	HIGH COUNTRY INC
Trade Name of Business: Mailing Address of Owner: P. 0. Box 11 DTS B	BOOME N.C.	28607
Work:	728-264-4734	Cell:
List the Property Identification Numbers and addresses/locations for the properties included in this application (attach list if needed):	s for the properties included i	this application (attach list if needed):
Property ID #: Address/Location:		
Property ID #:Address/Location:		
Property ID #:Address/Location:		
Non-Deferment Exemptions and Exclusions—Check or write in the exemption or exclusion for which this application is made. These exemptions or exclusions do not result in the creation of deferred taxes. However, taxes for prior years of exemption or exclusion may be recoverable if it is later determined that the property did not actually qualify for exemption or exclusion for those prior years.	vrite in the exemption or exclu ferred taxes. However, taxes f not actually qualify for exempt	ision for which this application is made. or prior years of exemption or exclusion on or exclusion on or exclusion.
[] G.S. 105-275(8) Pollution abatement/recycling [] G.S. 105-275(17) Veterans organizations	[] G.S. 105-278.5 [] G.S. 105-278.6	Religious educational assemblies Home for the aged, sick, or infirm
[] G.S. 105-275(18),(19) Lodges, fraternal & civic purposes [] G.S. 105-275(20) Goodwill Industries	[] G.S. 105-278.6 [] G.S. 105-278.6	Low- or moderate-income housing YMCA, SPCA, VFD, orphanage
[] G.S. 105-275(45) Solar energy electric system [] G.S. 105-275(46) Charter school property	[] G.S. 105-278.6A	CCRC-Attach Form AV-11 Other charitable, educational, etc.
		Charitable hospital purposes Medical Care Commission bonds
[] G.S. 103-276.4 Educational purposes (institutional)		
<u>Tax Deferment Programs</u> —Check the tax deferment program for which this application is made. ***These programs will result in the creation of deferred taxes that will become immediately due and payable <u>with interest</u> when the property loses eligibility. The number of years for which deferred taxes will become due and payable varies by program. Read the applicable statute carefully.***	n for which this application is r e and payable <u>with interest</u> w ayable varies by program. Re	nade. ***These programs will result in then the property loses eligibility. The ad the applicable statute carefully.***
	organized to receive and admi ure site of a historic structure	nister lands for conservation purposes
 G.S. 105-277.15A Site infrastructure land G.S. 105-278 Historic property-Attach copy of the local ordinance designating property as local ordinance designation and local ordinance	ocal ordinance designating prc te of low- or moderate-income	Site intrastructure land Historic property-Attach copy of the local ordinance designating property as historic property or landmark. Nonprofit property held as a future site of low- or moderate-income housing
Describe the property: Applachuan Theathle Soulding on King Street in Boo	is a his	toni Heathl
Describe how you are using the property. If another organizat property, and any income you receive from their use: "Usud puryoods, and for a	If another organization is using the property, give their name, how they heir use: Usud far Library stores and screen and story and store and surface.	e their name, how they are using the card screen for
AFFIRMATION: I, the undersigned, declare under penalties of law that this application and any attachments are true and correct to the best of my knowledge and belief. I have read the applicable exemption or exclusion statute. I fully understand that an ineligible transfer of the property or failure to meet the qualifications will result in the loss of eligibility. If applying for a tax deferment program, I fully understand that loss of eligibility will regult in removal from the program and the immediate billing of deferred taxes.	w that this application and ar exemption or exclusion staturill result in the loss of eligibnoval from the program and t	y attachments are true and correct to e. I fully understand that an ineligible lility. If applying for a tax deferment ne immediate billing of deferred taxes.
Signature(s) of Owner(s):	Title: Druiden	A Date: 5/1/17
(All tenants of a tenancy	Title:	Date:
in common must sign.)	Title:	Date:
The Tax Assessor may contact you for additional information after reviewing this application.	nal information after reviewir	g this application.
OFFICE USE ONLY: [] APPROVED [] DENIED BY:	REASON FOR DENIAL:	

Blank Page

AGENDA ITEM 7:

TAX MATTERS

D. Unpaid Real Estate Tax Bills

MANAGER'S COMMENTS:

Mr. Warren will present the unpaid real estate tax bills for Board consideration and retroactive direction for the advertisement, which has already taken place.

Board action is required to retroactively direct the advertisement of the unpaid real estate tax bills for 2017.

Blank Page

AGENDA ITEM 8:

VAYA HEALTH QUARTERLY REPORT

MANAGER'S COMMENTS:

Ms. Margaret Pierce, Finance Director, will present the Vaya Health Quarterly Financial Report as required by Statute.

No action is required.



WATAUGA COUNTY

FINANCE OFFICE

814 West King St., Room 216 - Boone, NC 28607 - Phone (828) 265-8007 Fax (828) 265-8006

MEMORANDUM

TO: Deron Geouque, County Manager FROM: Margaret Pierce, Finance Director SUBJECT: Vaya Health Quarterly Reports

DATE: May 1, 2017

Attached is a copy of the quarterly fiscal monitoring report (FMR) from Vaya Health, formerly Smoky Mountain Center, for the quarter ended March 31, 2017. This fiscal monitoring report was provided by Vaya Health to comply with the G.S. 122C-117(c).

excerpt from G.S. 122C-117(c)

(c) Within 30 days of the end of each quarter of the fiscal year, the area director and finance officer of the area authority shall provide the quarterly report of the area authority to the county finance officer. The county finance officer shall provide the quarterly report to the board of county commissioners at the next regularly scheduled meeting of the board. The clerk of the board of commissioners shall notify the area director and the county finance officer if the quarterly report required by this subsection has not been submitted within the required period of time. This information shall be presented in a format prescribed by the county. At least twice a year, this information shall be presented in person and shall be read into the minutes of the meeting at which it is presented. In addition, the area director or finance officer of the area authority shall provide to the board of county commissioners ad hoc reports as requested by the board of county commissioners.

LME / MCO NAME:		HEALTH		FOR THE PERIO	DD LINDING.	Watch	31, 2017
• •	uly = 1, August = 2, , June = 12)	======>		9			
. REPORT OF BUDGET VS. A Basis of Accounting:	ACTUAL Modified Accrual X	(1)	(2)	(3)	(4)	(5)	(6)
(check one)	Accrual	PRIOR		(3)	CURRENT YEAR	(3)	(0)
•		2015- BUDGET		DUDGET	ACTUAL	BALANCE	ANNUALIZED
ITEM EVENUE		BUDGET	ACTUAL	BUDGET	YR-TO-DATE	(Col. 3-4)	PERCENTAG
ervice Fees from LME-Delivered	Services	370,416	385,087	359,750	412,249	(52,499)	152.7
ledicaid Pass Through Funds		60,000	50,344	80,000	42,164	37,836	70.2
nterest Earned		141,000	229,841	221,000	180,626	40,374	108.9
Rental Income	in Itam 4 halaus)	53,772	53,772	53,772	40,329	13,443	100.0
Budgeted Fund Balance * (Detail Other Local	in item 4, below)	17,736,308 4,670,325	3,734,467	36,867,355 2,578,849	1,729,244	36,867,355 849,605	0.0 89.4
Total Local Funds		23.031.821	4.453.511	40,160,726	2,404,612	37,756,114	7.9
County Appropriations (by county	includes ABC Funds):		1,100,011	,,.	_,,	0.,.00,	
	ounty	37,825	37,825	50,000	37,500	12,500	100.0
	ounty	115,483	115,483	115,483	86,612	28,871	100.0
	ounty	189,566	189,566	189,566	142,175	47,392	100.0
	ounty	89,600	89,600	89,600	67,200	22,400	100.0
	ounty	600,000	600,000	600,000	450,000	150,000	100.0
	ounty	118,538	119,377	119,628	89,713	29,915	99.9
	ounty	75,000	75,000	75,000	56,250	18,750 3,750	100.0 100.0
	ounty	15,000 6,000	15,000 6,000	15,000 6,000	11,250 4,500	1,500	100.0
	ounty	101,900	116,762	101,900	75,450	26,450	98.
	ounty	528,612	528,612	528,612	396,459	132,153	100.0
	ounty	123,081	123,081	123,081	92,311	30,770	100.0
Macon C	ounty	106,623	106,623	106,623	79,967	26,656	100.0
	ounty	30,000	30,000	30,000	22,500	7,500	100.0
	ounty	67,856	67,856	67,856	50,892	16,964	100.0
	ounty	18,000	18,000	18,000	13,500	4,500	100.0
	ounty	76,991 102,168	78,314 102,168	77,991 102,168	58,873 76,626	19,118 25,542	100.0
	ounty	25,000	25,799	32,260	19,492	12,768	80.5
	ounty	99,261	99,261	99,261	74,446	24,815	100.0
	ounty	171,195	171,195	171,194	128,396	42,799	100.0
	ounty	264,200	266,718	266,810	199,419	67,391	99.6
Yancey C	ounty	26,000	26,000	26,000	19,500	6,500	100.0
Total County Funds		2,987,899	3,008,241	3,012,033	2,253,031	759,002	99.7
ME Systems Admin. Funds (Cos	st Model)						
DMH/DD/SAS Administrative Fun		2,441,587	2,441,587	-	-	-	
DMH/DD/SAS Services Funding	,	64,720,453	62,587,966	56,144,467	40,336,966	15,807,501	95.7
DMA Capitation Funding		304,657,129	307,814,900	317,256,176	238,684,422	78,571,754	100.3
DMA Risk Reserve Funding		6,217,492	6,258,689	6,474,616	4,809,132	1,665,484	99.0
All Other State/Federal Funds		101,000	80,566	17,000	15,945	1,055	125.0
Total State and Federal Fun	ds	378,137,661	379,183,708	379,892,259	283,846,465	96,045,794	102.6
TOTAL REVENUE		404,157,381	386,645,460	423,065,018	288,504,108	134,560,910	90.9
EXPENDITURES: System Management/Administrat	ion/Cara Coordination	52,065,620	46,275,865	58,774,212	34,066,846	24,707,366	77.2
ME Provided Services	ion/Care Coordination	4,042,644	2,850,572	2,997,722	2,412,334	585,388	107.3
Provider Payments (State Funds)		335,399,045	324,388,145	347,863,781	245,133,014	102,730,767	93.9
Provider Payments (Federal Fund	ls)	7,853,268	6,677,173	8,581,767	7,142,892	1,438,875	110.9
Provider Payments (County/Local		3,235,764	3,016,429	3,284,486	2,360,272	924,214	95.8
All Other		1,561,040	1,296,009	1,563,050	854,086	708,964	72.8
TOTAL EXPENDITURES		404,157,381	384,504,193	423,065,018	291,969,444	131,095,574	92.0
let Income (from Operations ar	nd Risk Reserve)		2,141,267		(3,465,339)		
, ,							
Beginning Unrestricted/Unassig Balance in Restricted DMA Risk	•		67,730,176 24,877,639		8,031,041 29,686,771		
diance in Restricted Dina Risi	THESE VE		24,077,000		25,000,771		
Current Estimated Unrestricted and percent of budgeted ex	/Unassigned Fund Balance	1.99%	8,031,041	-2.11%	(8,917,698)	(See Note Be	low about FB)
CURRENT CASH POSITION				-			
Current Cash in Bank (Including	g Risk Reserve)		107,021,213				
SERVICE EXCEPTIONS (Pr	ovided Based on System Capability)						
ervices authorized but not billed	(IBNR)		14,770,813				
	(2.11)		11,110,010				
					Utilized Year-	Remaining	
. DETAIL ON BUDGETED FU		,		Budgeted	to-Date	Balance	% Utilized
	/1516 MOE unspent-alloc to FY1617			170,735	128,051	42,684	75.0
	ngle Stream Replacement Funding 3@356 Urgent Care Funding			20,622,914	15,467,186	5,155,729	75.0 74.0
Other initiatives C				2,943,481 100,000	2,180,804	762,677 100,000	74.0 0.0
Other Initiatives W							
	estern Region Crisis Expansion orthern Region Crisis Expansion			9,500	9,500	-	100.0

Page 1 of 2 105

LME / MCO NAME:	VAYA HEALTH	FOR THE PERIO	FOR THE PERIOD ENDING:		March 31, 2017	
# of month in the fiscal y	ear (July = 1, August = 2, , June = 12) =======>	9	•			
Other Initiatives	FBC in Caldwell County	100,000	28,014	71,986	28.01%	
Other Initiatives	IDD Crisis Service Expansion	1,000,000	73,987	926,013	7.40%	
Other Initiatives	Integrated Collab Care Svc Initiatives	4,735,933	2,049,040	2,686,893	43.27%	
Other Initiatives	Admin Office - Relocation Fund	167,920	124,465	43,455	74.12%	
Other Initiatives	Technology Enabled Care and Expo	104,460	24,587	79,873	23.54%	
Other Initiatives	Youth Villages LifeSet Program	629,027	364,157	264,870	57.89%	
Other Initiatives	Mediation, Transcription & Other Legal	470,000	148,845	321,155	31.67%	
Other Initiatives	Equipment & Leasehold Improvements	807,338	171,350	635,988	21.22%	
Other Initiatives	TCLI Legal Aid	450,000	300,000	150,000	66.67%	
Other Initiatives	Replacement Bridge Funding	192,467	144,350	48,117	75.00%	
Other Initiatives	Data Security Initiatives	322,890	200,881	122,009	62.21%	
Other Initiatives	Medicaid Reform Readiness	125,000	53,223	71,777	42.58%	
Other Initiatives	Community Engagement/Awareness	654,830	611,876	42,954	93.44%	
Other Initiatives	Peer Run Recovery Centers	77,400	48,195	29,205	62.27%	
Other Initiatives	MAHEC	358,960	207,826	151,134	57.90%	
Other Initiatives	Jail Diversion	65,000	0	65,000	0.00%	
Other Initiatives	Medication Assisted Tx for Opioid Users	250,000	156,250	93,750	62.50%	
Other Initiatives	Project Search	70,000	32,162	37,838	45.95%	
Other Initiatives	Substance Use Recovery Housing	200,000	102,359	97,641	51.18%	
Other Initiatives	Veteran's Program	225,000	500	224,500	0.22%	
Other Initiatives	Rebranding	1,389,500	371,668	1,017,832	26.75%	
Other Initiatives	WNC SU Alliance	125,000	75,974	49,026	60.78%	
Total Fund Balance Appropriated/Utilized to Date		36,867,355	23,075,249	13,792,106	62.59%	
Total Fully Balance A	appropriated/offitzed to Date	30,007,333	25,075,245	13,792,100	02.33 /0	

^{*} We certify (a) this report to contain accurate and complete information, (b) explanations are provided for any expenditure item with an annualized expenditure rate greater then 110% and for any revenue item with an annualized receipt rate of less than 90%, and (c) a copy of this report has been provided to each county manager in the catchment area".

			4/28/2017		
LME / MCO Director	Date	LME/MCO Finance Officer	Date	Area Board Chair	Date

Quarterly Fiscal Monitoring Report - Explanation of Revenue and Expenditure Variances

VAYA HEALTH

For the period ending: March 31, 2017

ITEM Explanation

Revenues Less than 90%

Medicaid Pass Through Funds (70.3%) Fund Balance Appropriated (0.00%)

Other Local (89.4%)

Swain County MOE (80.6%)

Pass Through services not being used effective 12/31/16. Billing is direct between the Division and NCTracks.

Fund Balance Appropriation is budgeted - but no actual will be recorded on the financial statements.

SPC Grants and Buncombe County funds have been less than expected and the IDD Council Grant is a new grant that we

haven't started drawing down yet.

Swain County ABC funds are under the estimated Budget amount as of 3/31/2017.

Expenditures Exceeding 110%

Provider Payments (Federal Funds) (111.0%)

In programs such as GERO and Housing - the Federal Portion is utilized first causing the overutilization as of 3/31/2017.

(This variance will get less and less as the year goes by)

Other Notes

County MOE funds are recorded on an accrual basis - therefore the amount shown in the report above may not reflect the actual amount of funds received from each county.

If County Funds of less than 75% of the Annual Budgeted amount have been received - the remaining has been accrued and is considered a receivable at 3/31/2017.

If County MOE funds in excess of 75% of the Annual Budgeted amount have been received - the excess has been deferred and not reflected as income as of 3/31/2017.

Please note that any ABC funds collected will be shown in the same line as MOE funds for that county. ABC Funds are recorded on a Cash Basis.

The reason that the Unrestricted/Unassigned Fund Balance at the beginning of FY 15-16 is so much higher than Unrestricted/Unassigned Fund Balance at the beginning of of FY 16-17 is due to all the Commitments that the Board of Directors for Vaya Health have approved. These amounts have been removed from the <u>Unrestricted/Unassigned Fund Balance</u> Section and are now being considered <u>Board Committed Fund Balance</u>.

The Net Loss (Current Estimated Unrestricted/Unassigned Fund Balance) through 3/31/2017 is expected due to the use of Fund Balance for Community Reinvestment Initiatives and the \$20,622,914 reduction in Single Stream Funding for FY 16-17 that had to be replaced with Fund Balance.

AGENDA ITEM 9:

MISCELLANEOUS ADMINISTRATIVE MATTERS

A. A Resolution of Support for An Entrance to the Future Site of the Town of Boone Municipal Complex and County Ball Fields At the Intersection of Hwy 421 and Bamboo Road

MANAGER'S COMMENTS:

The Town of Boone has requested a letter of support regarding the construction of a new entrance at the intersection of Highway 421 and Bamboo Road. The purpose of the entrance will be to serve the new municipal complex along with the proposed county ball fields.

Board action is required adopt the resolution in support of the Town's request to construct a new entrance to the proposed municipal complex at the intersection of Highway 421 and Bamboo Road.

STATE OF NORTH CAROLINA

COUNTY OF WATAUGA

RESOLUTION OF SUPPORT FOR AN ENTRANCE TO THE FUTURE SITE OF THE TOWN OF BOONE MUNICIPAL COMPLEX AND **COUNTY BALL FIELDS** AT THE INTERSECTION OF HWY 421 AND BAMBOO ROAD.

WHEREAS, Watauga County has requested the North Carolina Department of Transportation (NCDOT) to close and relocate a portion of the roadway of Landfill Road (SR 1655); and

WHEREAS, Watauga County also intends to petition NCDOT to add Innovation Drive to the NCDOT state-maintained system; and

WHEREAS, the Town of Boone recently purchased 53.8 acres of property in between Brookshire Park and Blue Ridge Electric Membership Corporation; and

WHEREAS, the plans for this property include a municipal complex and County recreational fields.

NOW, THEREFORE, BE IT RESOLVED, that the Watauga County Board of Commissioners requests the North Carolina Department of Transportation to design an entrance for the proposed Town of Boone municipal complex and County ball fields at the intersection of Hwy 421 and Bamboo Road.

ADOPTED	this the	dav of	. 20 .

SEAL OF WATA	
Z Z Z Z Z Z Z Z Z Z Z Z Z Z Z Z Z Z Z	John Welch, Chairman Watauga County Board of Commissioners
ORPO	ATTEST:
A JORTH CAROLINA	Anita J. Fogle, Clerk to the Board

AGENDA ITEM 9:

MISCELLANEOUS ADMINISTRATIVE MATTERS

B. Town of Boone Easement Request

MANAGER'S COMMENTS:

The town is requesting approval of a temporary construction easement on the property owned by the county located on Shadowline Drive and currently occupied by the Arts Council. Staff will notify the Arts Council in the event that the Board approves the easement. The purpose of the temporary construction easement is to allow the town to upgrade an existing culvert that will service a proposed new development.

Board action is required to grant the temporary construction easement on county owned property located on Shadowline Drive.

Prepared by: Allison M. Meade, Esquire

Mail after recording to: Town of Boone, 567 West King Street, Boone, NC 28607

STATE OF NORTH CAROLINA WATAUGA COUNTY

TEMPORARY CONSTRUCTION EASEMENT

(Shadowline Culvert Replacement: PIN 2910534544000)

THIS TEMP	ORARY CONSTRUCTION EASEMENT, made and entered into this
day of	, 2017 by and between Watauga County, a North Carolina body
politic (herein "Grant	or") and the Town of Boone, a North Carolina municipal corporation
(herein "Grantee"). 7	The designation Grantor and Grantee as used herein shall include said
parties, their heirs, su	ccessors and assigns and shall include singular, plural, masculine, feminine,
or neuter as required	by context.

WITNESSETH

WHEREAS, Grantor is the owner of a certain tract of land located in Watauga County, North Carolina, and more particularly described in Book of Records 1636, Page 261 and recorded in the Office of the Register of Deeds for Watauga County, North Carolina (herein "Real Property"); and

WHEREAS, Grantee desires to construct stormwater improvements by replacing existing culvert with a designed culvert underneath Shadowline Drive as part of the Shadowline Culvert Replacement Project (herein "Project"); and

WHEREAS, the Project will be a benefit to the area by reducing the impact of stormwater within the vicinity of Shadowline Drive; and

WHEREAS, in order to construct the Project, Grantee requires a temporary construction easement to gain entry upon and access over a portion of the Real Property of the Grantor to perform the work necessary to complete the Project (herein "Easement Area"); and

WHEREAS, the Grantee is responsible for all cost associated with completing the Project and the work within the Easement Area, which may include, but is not limited to:

altering and repairing portions of curbs, hardscapes, lawn areas, landscaping, utility services, or other ancillary items; and

WHEREAS, this Temporary Construction Easement will terminate upon the completion of the Project;

NOW, THEREFORE, for valuable consideration, the receipt and sufficiency of which is hereby acknowledged, the Grantor by these presents does hereby grant, donate and convey unto the Grantee a temporary construction easement and authorizes the Grantee to access, enter, and perform work on the Easement Area as set forth herein, for the purposes of constructing and completing the Project.

TEMPORARY CONSTRUCTION EASEMENT

IT IS UNDERSTOOD AND AGREED BETWEEN THE GRANTOR AND THE GRANTEE THAT:

- 1. The Temporary Construction Easement granted herein is more particular described as follows:
 - a. "Construction Easement No 5," consisting of approximately 0.002 acres, as shown on the attached Exhibit A, which is incorporated herein by reference.
- 2. The Temporary Construction Easement granted herein is for the purposes of: excavation; digging; storing dirt; storing supplies and materials; moving and using equipment; replacing stormwater culvert; stabilizing the site; restoring surfaces; and generally carrying out the completion of the construction of the stormwater culvert replacement and associated restoration over and upon a portion of the Grantors' Real Property for all purposes in connection with construction of the Project.
- 3. Grantee shall have the right to do all things necessary or convenient to the rights granted herein; including, but not being limited to, the following:
 - a. That the Grantee shall have the right to clear the Easement Area described above and the right, but not the obligation, to keep the Easement Area clear at all times, and the right to remove from the Easement Area all brush, trees and other obstructions, and to go upon said Easement Area whenever necessary for the purpose of clearing the same and removing there from all brush, trees and other obstructions of any kind.
 - b. That the Grantee shall have the right to grade, fill, install replacement stormwater culvert, fill existing stormwater culvert, pump around for working in the dry, site stabilization, and make access improvements within the Easement Area in connection with the stormwater improvements on the adjacent right of way.
- 4. The Grantor shall have the full power and right to use the land over which the easement granted herein exists for all purposes not inconsistent with the rights acquired hereto and the

use thereof by Grantee, except that Grantor shall not cause: (1) the Easement Area to be undermined in any way; (2) any buildings, walls, septic tanks, absorption pits, underground or overhead storage tanks or burial ground to be placed on the Easement Area; and (3) Grantee's facilities to be interfered with or endangered by Grantor, their heirs, successors or assigns.

- 5. The Grantee agrees to restore said Easement Area after construction of the Project and all related accessories to substantially the same condition as existed before construction.
- 6. This Temporary Construction Easement shall expire upon final completion of the Project.

TO HAVE AND TO HOLD the Grantor hereby grants said Temporary Construction Easement unto said Grantee, its successors and assigns, upon the terms and for the duration set forth above.

IN WITNESS WHEREOF, the Grantor has hereunto set his/her hands and seals, this the day and year first above written and if corporate, by its duly authorized representative.

GRANTOR: WATAUGA COUNTY			
WATAUGA COUNTY			
By: Deron Geouque			
<u>*</u>			
County Manager			
Attested By:(SEAL) Anita J. Fogle, Clerk, Watauga County			
STATE OF NORTH CAROLINA COUNTY OF WATAUGA			
I, a Notary Public of the County and State aforesaid, certify that Anita J. Fogle personally appeared before me this day and acknowledged that she is the Clerk for the County of Watauga, a North Carolina body politic, and that by authority duly given and as an act of the County of Watauga, the foregoing instrument was signed in its name by its County Manager, Deron Geouque, and attested by her as the County Clerk.			
Witness my hand and official stamp or seal, this day of, 2017.			
Notary Public			
Printed Name of Notary Public			
My Commission Expires:			

GRANTEE:		
The foregoing instrument is approved, this _	day of	, 2017.
	Town of Boone	
	By:	
Attested By: Christine Pope, Clerk, Town of	(SEAL) f Boone	
STATE OF NORTH CAROLINA COUNTY OF WATAUGA		
I, a Notary Public of the County and Spersonally appeared before me this day and Boone, a North Carolina municipal corporat of the Town of Boone, the foregoing instrum Brantz , and attested by her as the Town Cle	acknowledged that she is the Clerk tion, and that by authority duly give ment was signed in its name by May	for the Town of an and as an act
Witness my hand and official stamp or seal,	this day of	, 2017.
Notary Public	_	
Printed Name of Notary Public	_	
My Commission Expires:		

DB 1224/PG 666 DB 210/PG 212 PB 19/PG 316 WATAUGA COUNTY PIN NO. 2910534544000 SHADLINE LIMITED PARTNERSHIP DB 1636/PG 261 PIN NO. 2910536437000 DB 408/PG 340 PB 13/PG 058 NEW RIVER TOWNSHIP WATAUGA COUNTY, NORTH CAROLINA LEGEND AXLE FOUND OTIPF = OPEN TOP IRON PIN FOUND △ CP = CALCULATED POINT

○ NLF = PK NAIL FOUND INDICATES PROPERTY LINE INDICATES LINE NOT SURVEYED AT THIS TIME ---- INDICATES TIE LINE -ROW-INDICATES RIGHT OF WAY LINE - - - - INDICATES STREAM OR RIVER LINE - - INDICATES TEMPORARY CONSTRUCTION EASEMENT LINE THIS MAP IS NOT A CERTIFIED SURVEY AND HAS NOT BEEN REVIEWED BY A LOCAL GOVERNMENT AGENCY FOR COMPLIANCE WITH ANY APPLICABLE LAND DEVELOPMENT REGULATIONS. G.S. 47-30 section F-11-n and no field work was performed by McGill Associates, PA

APRIL 7, 2017

DATE

PIN NO. 2910438349000

TEMPORARY CONSTRUCTION EASEMENT FOR:

TOWN OF BOONE

ACROSS THE PROPERTIES OF:

PIN NO. 2910521985000

SHADOWLINE PARTNERS, LLC PAUL BROWN ENTERPRISES

CD00345 SURVEY PROJECT BUCK Meeting4 N: 903673.98 McGILL PROJECT No. 16.00175 E: 1214935.79 WATAUGA COUNTY SHADOWLINE NORTH (2011) PARTENRS, LLC PIN 2910534544000 PIN 2910438349000 DB 1636/PG 261 DB 1224/PG 666 CONSTRUCTION PB 19/PG 316 GRID N NAD83 EASEMENT NO. CONSTRUCTION EASEMENT NO. 2 CONSTRUCTION 1/2" OTIPF EASEMENT NO. IN STUMP L3 SHADOWLINE PARTNERS, LLC PIN 2910438349000 DB 1224/PG 666 PB 19/PG 316 L15 A CONSTRUCTION SHADLINE LIMITED PARTNERSHIP EASEMENT NO. 4 L30-PIN 2910536437000 DB 408/PG 340 PB 13/PG 058 PAUL BROWN ENTERPRISES PIN 2910521985000 DB 210/PG 212 CONSTRUCTION EASEMENT NO. 3 **EXHIBIT** A PAUL BROWN ENTERPRISES PIN 2910521985000 DB 210/PG 212 SHEET 1 OF 2 ENGINEERING PLANNING FINANCE **GRAPHIC SCALE** 1 INCH = 40 FEET55 BROAD STREET ASHEVILLE, NC 28801 PH. (828) 252-0575 FIRM LICENSE # C-0459

PROJECT LOCATION

PROJECT LOCATION

Revery

Revery

Watauga Welliage
Shopping Center

Watauga Williage
Shopping Center

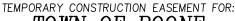
VICINITY MAP

EASEMENT TABLE			
	CONSTRUCTION EASEMENT NO. 1		
	SQ. FT.	ACRES	
PIN NO. 2910438349000	3,205	0.074	
PIN NO. 2910436349000	CONSTRUCTION EASEMENT NO. 2		
	SQ. FT.	ACRES	
	202	0.005	
	CONSTRUCTION EASEMENT NO. 3		
PIN NO. 2910536437000	SQ. FT.	ACRES	
	1,404	0.032	
	CONSTRUCTION EASEMENT NO. 4		
PIN NO. 2910521985000	SQ. FT.	ACRES	
- TWO TO 2010021000000	1053	0.024	
	CONSTRUCTION E	ASEMENT NO. 5	
PIN NO. 2910534544000	SQ. FT.	ACRES	
2370337377000	97	0.002	

RDAN AC PLS L-4956

SEAL

APRIL 7, 2017 DATE



TOWN OF BOONE

ACROSS THE PROPERTIES OF:

SHADOWLINE PARTNERS, LLC PAUL BROWN ENTERPRISES

PIN NO. 2910438349000 DB 1224/PG 666 PB 19/PG 316 PIN NO. 2910521985000 DB 210/PG 212

WATAUGA COUNTYPIN NO. 2910534544000
DB 1636/PG 261

PARTNERSHIP
PIN NO. 2910536437000
DB 408/PG 340
PB 13/PG 058

SHADLINE LIMITED

NEW RIVER TOWNSHIP
WATAUGA COUNTY, NORTH CAROLINA

NOTES:

- No field work was performed by McGill Associates to complete this map. Boundary information used was taken from a survey by Donald H. McNeil, Appalachian Professional Land Surveyors & Consultants, PA, dated November 17, 2016, entitled "Topographic Survey for Shadowline Partners, LLC", Job Number 16208.
- 2. Office work completed: April 7, 2017.
- 3. Areas computed by coordinate method.
- Property shown hereon is subject to all right-of-ways, easements, reservations and restrictions which exist as a matter of record or exist de facto.
- 5. Property shown hereon is subject to the rules, regulations, ordinances and/or jurisdictions of local, state, and/or federal agencies if any. The requirements of said rules, regulations, ordinances, and/or the limits of said jurisdictions are not shown hereon unless stated otherwise.
- Underground installations or improvements including building foundations have not been located except as shown hereon. Call NC811 at *811 before digging.
- 7. Not all above ground improvements are shown.
- All distances shown on this map are horizontal ground lengths unless otherwise noted.
- No missing corners were set by surveyor except as shown hereon as 'RRS'
- 10. Easement areas designated as proposed shall remain proposed until a document of title is filed in the office of the Register of Deeds in the county where the land lies, that is signed by the owner/owners, stating their intent and referencing this plat.
- This survey was prepared without the benefit of an abstract of title. Matters of property title should be referred to an attorney—at—law.
- Adjoining property owner, deed, plat and PIN information taken from the Watauga County Courthouse and GIS Website.

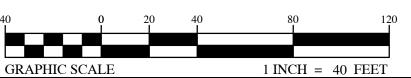
McGILL PROJECT No. 16.00175

SURVEY PROJECT BYCS Meeting4

CD00345

LINE TABLE		LINE TABLE			
LINE	NE BEARING DISTANCE		LINE	BEARING	DISTANCE
L1	S23°01'50"E	12.16	L21	S23°01'50"E	51.63'
L2	N60°44'53"E	9.82'	L22	S41°14'10"W	31.00'
L3	S88*08'38"E	80.61	L23	S41°14'10"W	15.54'
L4	N80°25'06"E	13.25'	L24	S23°01'50"E	38.46'
L5	S89*02'06"E	19.19'	L25	N51°02'20"E	119.55'
L6	S89*06'00"E	12.71'	L26	N50°30'16"E	4.04'
L7	S40*42'58"E	5.21'	L27	N29*58'43"W	4.28'
L8	N50*30'16"E	8.00'	L28	S29*58'43"E	9.35'
L9	N77*45'06"W	5.38'	L29	N81°32'08"E	59.30'
L10	N88°46'42"W	27.36'	L30	N75°34'27"E	12.05'
L11	S72°01'56"W	11.03'	L31	S15°06'49"W	6.90'
L12	N51°15'38"E	54.17'	L32	S3*47'59"E	52.95'
L13	S75*16'50"W	26.64'	L33	S0*06'24"E	26.76
L14	N61°36'18"W	40.72'	L34	S63°28'32"W	10.10'
L15	N77*38'46"W	20.28'	L35	N46*12'12"W	21.63'
L16	N77*38'46"W	10.92'	L36	N29*43'23"W	17.89'
L17	N12*23'34"E	16.42'	L37	N59 ' 12'24"E	15.27
L18	S53*50'54"E	9.66'	L38	N41°08'35"E	14.34'
L19	S84°04'27"E	9.63'	L39	N3°47'51"E	16.14'
L20	N64°17'46"E	27.96'	L40	N8*55'44"W	22.80'

SHEET 2 OF 2





Blank Page

AGENDA ITEM 9:

MISCELLANEOUS ADMINISTRATIVE MATTERS

C. Announcements

MANAGER'S COMMENTS:

The Trustees of Caldwell Community College & Technical Institute invites the Board of Commissioners to a meeting on Wednesday, May 17, 2017, at 6:00 P.M. at the Watauga Instructional Facility on Hwy 105 Bypass, Boone NC, in Room 112.

The US Army Corps of Engineers invites you to a Ribbon-cutting Ceremony for the Watauga Section 206 Project on Thursday, May 25, 2017, at 11:00 A.M. at the Covered Bridge at the Town of Boone Greenway.

OASIS invites you to a breakfast on Wednesday, May 24, 2017, from 7:30 – 11:00 A.M. at the Family Justice Center to view the space created to improve services for survivors and meet other partners.

The Military Officers Association of America's 11th Annual Memorial Day Program will be held at Boone Mall on Monday, May 29, 2017, with the ceremony commencing at 10:30 A.M. Please see the invitation for more details.



Caldwell Community College and Technical Institute

Office of the President

April 20, 2017



Mr. Deron Geouque Watauga County Manager 814 West King Street, Suite 205 Boone, NC 28607

Dear Mr. Geouque:

The Trustees of Caldwell Community College and Technical Institute would like to schedule a joint meeting of the College Board of Trustees, the Watauga County Commissioners, and the Watauga County Board of Education. The meeting is scheduled for Wednesday, May 17, 2017 at 6:00 p.m. at the Watauga Instructional Facility on Hwy 105 By-pass, Room 112.

Please check the date and time with the Commissioners and let my assistant, Donna Church know either by e-mail: dchurch@cccti.edu or phone: 828-726-2210, if May 17, 2017 at 6:00 p.m. will accommodate the Watauga County Commissioners schedule. Since a meal will be provided, please let us know who will be attending by Monday, May 8, 2017.

Sincerely,

Mark J. Poarch, Ed.D.

President

dlc



The U.S. Army Corps of Engineers

Cordially invite you to a

Ribbon-cutting Ceremony

for the

Watauga Section 206 Project

Thursday, May 25, 2017 11:00 a.m. at the Covered Bridge at the Town of Boone Greenway



Park in the State Farm Parking Lot, 300 Dale Street, also listed at 206 Intramural Field Dr. off of Dale
Street.

You are invited!

Family Justice Center Breakfast

Please drop in to see the space we're creating to improve services for survivors and meet other FJC partners!

WEDNESDAY, MAY 24TH 7:30 A.M UNTIL 11 A.M.

> OASIS, Inc. 225 BIRCH STREET, SUITE 4 BOONE, NC 28607

FOR MORE INFORMATION PLEASE CONTACT JEANIE FUTRELLE, COMMUNITY@OASISINC.ORG (828) 264-1532





High Country Chapter P.O. Box 3312 Boone, NC 28607 May 1, 2017



On behalf of the High Country Chapter of the Military Officers Association of America (MOAA), I am delighted to extend an invitation to you, or a representative of your organization, to attend the 11th annual Memorial Day Ceremony at the Boone Mall on Monday, May 29, 2017 as an honored guest. The Watauga Community Band will play a medley of patriotic music starting at 10:30 AM and the program will begin at 11:00 AM. We will seat our elected officials, dignitaries and representatives from local military organizations at 10:45 AM in a VIP section. The Colors will be posted by the Watauga High School Marine Corps JROTC followed by the Pledge of Allegiance, National Anthem and a special program honoring those who gave their lives in the defense of our Nation.

There will be tables for military veterans' organizations to display information and answer questions for the 350 plus people we expect to attend, many of whom have served our country in uniform dating back to WWII. This event is the opportunity to honor our servicemen and women for what they have done for this great nation in protecting our freedoms and to recognize the families of our military personnel who have also sacrificed over the years.

Please plan to attend and encourage your associates, friends and families to join us. Wearing of appropriate uniforms by veterans and military organizations is encouraged. We appreciate your support and look forward to your participation on May 29th.

Sincerely,

Fred Schmitt, CAPT, USCG (Ret)
President, High Country Chapter MOAA
<u>Fredschmitt5@gmail.com</u>
828-260-0008















PUBLIC COMMENT
AGENDA ITEM 11:
Break
AGENDA ITEM 12:
CLOSED SESSION
Attorney/Client Matters – G. S. 143-318.11(a)(3) Personnel Matters – G. S. 143-318.11(a)(6)

AGENDA ITEM 10:

POSSIBLE ACTION AFTER CLOSED SESSION

AGENDA ITEM 13: